IMENTOLOG

International Association of Sedimentologists

the journal of the

High-frequency cycles of brachiopod shell beds on subaqueous delta-scale clinoforms (early Pliocene, south-east Spain)

DIEGO A. GARCÍA-RAMOS (D) and MARTIN ZUSCHIN (D) Department of Palaeontology, University of Vienna, Althanstrasse 14, A-1090, Vienna, Austria

Associate Editor – Christopher Fielding

ABSTRACT

During the early Pliocene, subaqueous delta-scale clinoforms developed in the Águilas Basin, in a mixed temperate carbonate-siliciclastic system. The facies distribution is consistent with the infralittoral prograding wedge model. Stacking patterns and bounding surfaces indicate that the clinoforms formed during the highstand and falling sea-level stages of a high rank cycle. Twenty-two prograding clinothems were recognized over a distance of \geq 1 km. Biostratigraphic data indicate a time span shorter than 700 kyr for the whole unit (MPl3 biozone of the Mediterranean Pliocene). Cyclic skeletal concentrations and occasional biostromes of suspension feeders (terebratulid brachiopods, modiolid bivalves and adeoniform bryozoan colonies), slightly evolved glauconite and occasional Glossifungites ichnofacies formed on the clinoforms during high-frequency pulses of relative sea-level rise. During such stages, increased accommodation space in the topsets of the clinoforms caused a strong reduction of terrigenous input into the foresets and bottomsets. This provided favourable conditions for the development of these suspension feeder palaeocommunities. During stillstand stages, however, reduced accommodation space in the topsets eventually resumed progradation in the foresets. There, the abundance of Ditrupa tubes indicates frequent siltation events that extirpated the terebratulid populations and other epifaunal suspension feeders in the foreset and bottomset subenvironments. The occurrence of shell beds on the clinoforms suggests that this case study represents lower progradation rates than standard examples where shell beds bound the clinobedded units at their base and top only. Importantly, the distributions of biofacies and ichnoassemblage associations contribute significantly to the understanding of the effects of relative sea-level fluctuations on the evolution of subaqueous delta-scale clinoform systems.

Keywords Brachiopods, clinoforms, high-frequency sea-level changes, mixed carbonate–siliciclastic systems, sequence stratigraphy, shell beds.

INTRODUCTION

The duration of cycles is the traditional criterion to discriminate the hierarchical order of stratigraphic sequences (Mitchum & Van Wagoner, 1991; Vail *et al.*, 1991). The assignment of sequences to orders, however, can be difficult and arbitrary because the structure of the sedimentary record conforms to a continuum rather than to distinct modes of abundance classes of cycle duration (Drummond & Wilkinson, 1996; Schlager, 2004, 2010). Many authors advocate analyzing hierarchy based on the relative scale and magnitude of sequences (Embry, 1993, 1995; Catuneanu, 2006; Neal & Abreu, 2009; Catuneanu *et al.*, 2011). Accordingly, high rank (low frequency) and low rank (high frequency) sequences are established on a case by case basis using observations from the rock record. For example, the sequence of largest magnitude in a particular

 ${\ensuremath{\mathbb C}}$ 2018 The Authors. Sedimentology published by John Wiley & Sons Ltd on behalf of

International Association of Sedimentologists

This is an open access article under the terms of the Creative Commons Attribution License, which permits use,

distribution and reproduction in any medium, provided the original work is properly cited.

basin can be designated by the generic rank 'N', and successively lower rank sequences can be designated by ranks 'N-1', 'N-2', etc. (e.g. Massari & Chiocci, 2006). Such hierarchical systems can serve as a template for comparison with other study areas and, if good chronological control is available, these ranks can be evaluated in light of cycle duration to reconcile both approaches (Schlager, 2010). The physical expression of sequences can include the relative extension of unconformities, depth of incision of fluvial valleys, geometric relationships between the building blocks of composite sequences, magnitude of facies shifts, relative scale of clinoforms (Thorne, 1995; Helland-Hansen et al., 2012; Patruno et al., 2015), or the development of onlap, backlap, downlap and toplap shell beds (Kidwell, 1991; Abbott, 1997; Naish & Kamp, 1997; Kondo et al., 1998; Di Celma et al., 2005; Hendy et al., 2006; Zecchin & Catuneanu, 2013). Except for largescale outcrops, however, where the relationships between the rank of sequences and the distribution of shell beds can be directly traced (Beckvar & Kidwell, 1988; Massari & D'Alessandro, 2012; Zecchin & Catuneanu, 2017) (Fig. 1A), exposures with limited spatial extent hamper the observation of clinoforms. In such cases, the rank of sequences defined by the position and geometric relationship of condensed shell beds with the sequence building blocks can be difficult to elucidate (Fürsich et al., 1991; Ruffell & Wach, 1998).

This study documents the distribution of cyclically arranged brachiopod shell beds in the Águilas Basin (south-east Spain) in extensive outcrops of Pliocene sediments. These pavements formed on the distal part of lower rank delta-scale (i.e. tens of metres high) clinoforms (Fig. 1B and C). Importantly, this contrasts with other examples where onlap and backlap shell beds bound lower rank delta-scale clinoforms (e.g. Massari & D'Alessandro, 2012) (Fig. 1A). Determining the scale of clinoforms in the current study area enables the identification of low rank onlap and backlap shell beds. Moreover, the development of condensed shell beds on clinoforms implies lower progradation rates than those where clinoforms of comparable scale/rank lack such hiatal concentrations.

NOMENCLATURE

Clinoforms, clinothems and scale

Clinoforms are sloping depositional surfaces commonly associated with prograding strata (Pirmez et al., 1998; Patruno et al., 2015, and references therein). These surfaces consist of gently dipping topset and bottomset parts bounded by a basinward steeper-dipping portion termed the foreset (Gilbert, 1885) (Fig. 2A). The sedimentary deposits (or stratal packages) bounded by two successive clinoforms of the same hierarchy/rank are termed 'clinothems' (Rich, 1951; Anell & Midtkandal, 2015: Patruno *et al.*, 2015) (Fig. 2A). In short, clinoforms are surfaces and clinothems are the deposits between them. Depending on the geometry of the clinoform, there are one or two slope break points of maximum curvature, known as 'rollovers'. An 'upper rollover' connects the topset with the foreset and a 'lower rollover' connects the foreset and the bottomset (Walsh et al., 2004; Mitchell, 2012; Patruno et al., 2015) (Fig. 2A). The rollover separating the topset and foreset has also been referred to as shoreline break, breakpoint, brinkpoint, offlap break or shelfbreak, depending on the scale of the clinoform and the sedimentary environment (Vail et al., 1991; Hernández-Molina et al., 2000; Soria et al., 2003). Concerning the spatial scale, clinoforms are fractal structures that display a huge vertical range, in the order of centimetres to thousands of metres (Thorne, 1995; Pirmez et al., 1998; Patruno et al., 2015). Accordingly, in a proximal to distal transect, large clinoforms have been classified as subaerial delta and subaqueous delta clinoforms (both tens of metres high), shelf prisms (ca 100 to 500 m high) and continental margin clinoforms (thousands of metres high) (Helland-Hansen et al., 2012; Patruno et al., 2015) (Fig. 2B).

In rare cases, all four types are found to prograde synchronously in the same basin, forming a compound clinoform system (Patruno *et al.*, 2015) (Fig. 2B and C). In physical-accommodation dominated systems (*sensu* Pomar & Kendall, 2008), the relative progradation rates decrease from subaerial and subaqueous deltas, to shelf prisms and then to continental margin clinoforms (Patruno *et al.*, 2015) (Fig. 2B). This is important because the relative progradation rates can help to reconcile the duration of relative sea-level cycles and their physical expression in the rock record.

Delta-scale clinoforms

Both subaerial and subaqueous delta-scale clinoforms display a vertical range of tens of metres. Subaerial and subaqueous deltas should not be confused, because the former have a topset entirely or partially above sea-level (Postma,

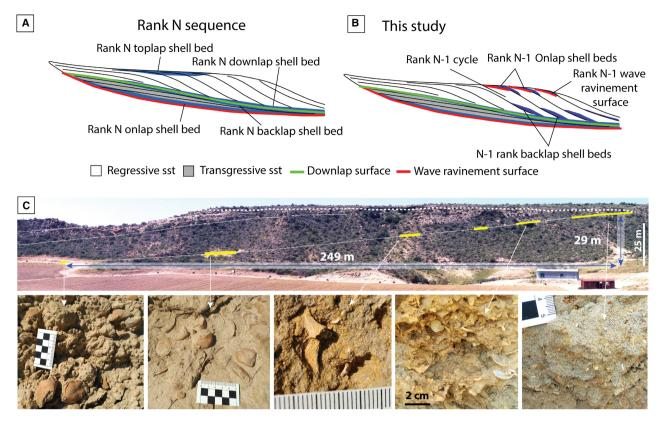


Fig. 1. Idealized sketch of the sequences with the location of condensed shell beds and the conceptual framework for a hierarchical classification of ranks based on geometry and scale. (A) Rank N sequence with indication of rank N onlap, backlap, downlap and toplap shell beds (adapted from Zecchin, 2007). (B) Rank N sequence indicating the position of both rank N and rank N-1 shell beds as described in this study. (C) Outcrop example of rank N-1 shell beds on a Pliocene subaqueous delta-scale clinoform (low rank) in the Águilas Basin (from proximal to distal: *Schizoretepora* – rhodolith debris, *Schizoretepora* and *Terebratula* facies).

1990), whereas the latter have the whole clinoform (topset, foreset and bottomset) submerged (Fig. 2C). Moreover, the rollover in subaerial deltas can be coincident with or very close to the shoreline, whereas in subaqueous deltas the rollover is on average several kilometres away from the shoreline.

In a meta-analytical study of clinoform geometry and scale, Patruno *et al.* (2015) differentiated two types of subaqueous delta-scale clinoforms: sand-prone and mud-prone. This distinction is relevant because the former display higher foreset gradients and their rollovers are closer to the shoreline than in the latter (Patruno *et al.*, 2015). The terminology of Patruno *et al.* (2015) focuses on the geometric description of clinoforms. Similar terms related to geometric aspects include 'distally steepened ramp' (Read, 1985) for carbonate environments (see also Pomar, 2001).

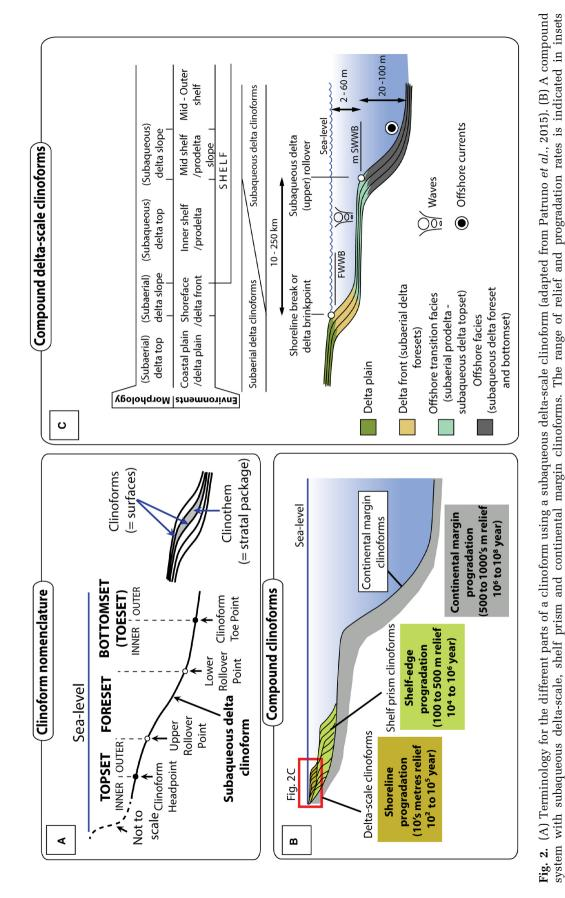
Other terms have been proposed following a genetic approach. For example, Hernández-Molina *et al.* (2000) introduced the term

'infralittoral prograding wedge' (IPW) for a morpho-sedimentary system characterized by narrow, shore-parallel, sigmoidal-shaped sedimentary bodies that prograde below the wave base in the offshore transitional zone of wave-dominated coasts. Geometrically, this system belongs to the category of sand-prone subaqueous delta-scale clinoforms of Patruno et al. (2015). Such a distinction is helpful because prograding reef platforms also produce subaqueous delta-scale clinoforms (Franseen & Mankiewicz, 1991; Pomar & Ward, 1994; Braga & Martín, 1996; Cuevas-Castell et al., 2007; Kleipool et al., 2017) but the genetic factors and resulting facies are quite different from those of an IPW (Pomar & Kendall, 2008).

Mixed carbonate–siliciclastic 'hybrid' deposits

For mixed carbonate–siliciclastic systems, the term 'hybrid' is often used in the literature to

© 2018 The Authors. *Sedimentology* published by John Wiley & Sons Ltd on behalf of International Association of Sedimentologists, *Sedimentology*, **66**, 1486–1530



© 2018 The Authors. *Sedimentology* published by John Wiley & Sons Ltd on behalf of International Association of Sedimentologists, *Sedimentology*, **66**, 1486–1530

(adapted from Patruno et al., 2015). (C) Compound delta-scale clinoform system with either shoreline or subaerial delta-scale, and subaqueous delta-scale

clinoforms (adapted from Patruno *et al.*, 2015): m SWWB, mean storm weather wave base; FWWB, fair weather wave base.

quickly convey the mixed character of sediments with fractions of both carbonate and siliciclastic components (Mount, 1984; Flügel, 2004; Tomassetti & Brandano, 2013; Nalin *et al.*, 2016; Zecchin & Catuneanu, 2017). Nalin *et al.* (2016) used this term for mixed deposits with a siliciclastic fraction, in particular, between 20% and 50%.

Synthem

A synthem is an unconformity-bounded unit (Ruban, 2015). In this study, the term refers to the units bounded by the local high rank unconformities.

'Pristine' preservation

This study uses the term 'pristine' as a shortcut to refer to bioclasts that barely display any signs of biostratinomic alteration. These bioclasts are articulated and complete, with well-preserved ornamental features, and have not been subject to macrobioerosion and/or encrustation by epizoan organisms.

GEOLOGICAL SETTING

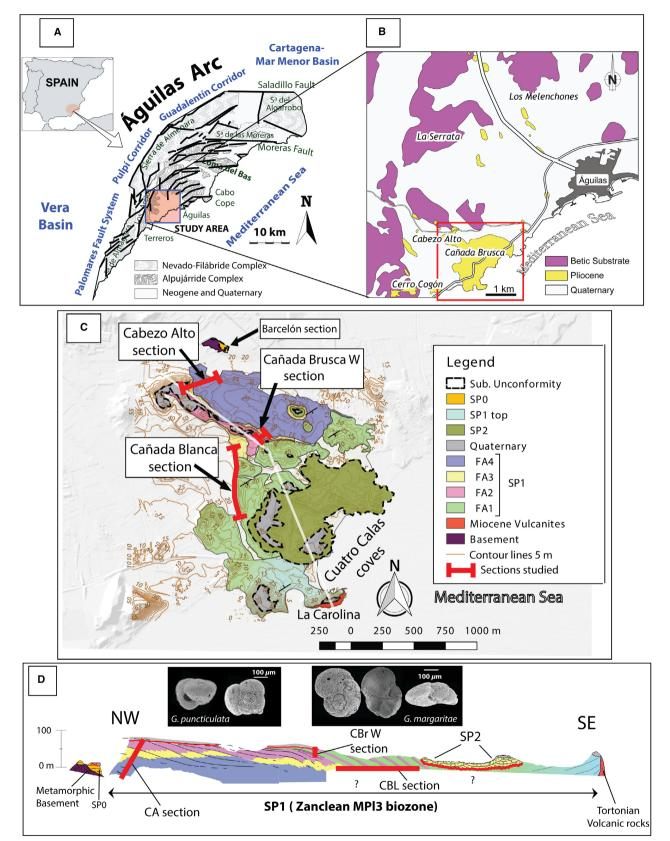
The Águilas Arc (south-east Spain) (Fig. 3A), which belongs to the Inner Zones of the Betic Cordillera, is a tectonic megastructure that extends onshore over a distance of 60 km along a south-west/north-east axis. The megastructure resulted from a north-south or north-west/ south-east rigid-plastic indentation of a crustal block that began in the Early Miocene due to collision of the African and Eurasian plates in the Western Mediterranean and is still active today (Coppier et al., 1989; Griveaud et al., 1990). This arc is delimited to the south-west and north-east by systems of left-lateral and right-lateral strike slip faults (Palomares, Cocón-Terreros and Moreras fault systems) (Coppier et al., 1989; Silva et al., 1993). The internal sector of this arc comprises five small basins that are open to the Mediterranean (Bardají *et al.*, 1999); their opening was probably caused by an important collapse of the southern margin of the arc, associated with transtension (Coppier *et al.*, 1989). These basins probably acted as rias (i.e. estuaries encased in high-relief fluvial valleys) and then as coastal embayments during the early Pliocene (Dabrio *et al.*, 1991; García-Ramos *et al.*, 2014). This study focuses on the south-western sector of the Águilas Basin (Fig. 3B and C), located some 5 km south-west of the town of Águilas, where the succession of Pliocene marine sediments is most complete (Montenat *et al.*, 1978).

STRATIGRAPHIC FRAMEWORK

Pliocene deposits in the current study area can be attributed to three synthems: SP0 (MPl1– MPl2 *pro parte* biozones), SP1 (MPl3 biozone) and SP2 (possibly MPl4) (Fig. 3D). The focus here is on the prograding succession of synthem SP1. The topmost part of SP1 consists of carbonates of an isolated platform abutting a volcanic ledge, that is an entirely different morpho-sedimentary system and therefore beyond the scope of this study (Fig. 3C and D). To provide a stratigraphic framework, SP0, SP1 and SP2 are briefly outlined.

The SP0 synthem is represented by glauconyrich condensed deposits. At the 14 m thick El Barcelón section (Fig. 3C), beds are oriented N79°E/8°SE. A sharp transgression over metamorphic rocks of the Palomas Unit (Alpujárride Complex, Inner Betic Zones) (Álvarez & Aldava, 1985) is recorded at the base. Planktonic foraminifera from SP0 indicate the MPl1 and MPl2 biozones of the Mediterranean Pliocene (Montenat et al., 1978; García-Ramos et al., 2012). Based on benthic and planktonic foraminifera, García-Ramos et al. (2014) proposed a shallowing upward trend evolving up-section to assemblages of shallow-water benthic foraminifera, devoid of planktonic foraminifera. In this section, the top of SP0 is truncated and overlain by

Fig. 3. Location of the study area in south-east Spain. (A) Tectonic Águilas Arc (modified from Bardají *et al.*, 2001). (B) Detail of the Águilas Basin with indication of outcrops of Pliocene age. (C) Cartographic sketch of the studied sector in the Cañada Brusca area, including Pliocene synthems (SP0, SP1 and SP2), the main facies associations in SP1 (FA1 to FA4), and location of the studied sections or those mentioned in the text. (D) Schematic cross-section of the studied sector to show the relationship of the identified Pliocene synthems, with indication of the studied sections (CA, Cabezo Alto; CBr W, Cañada Brusca W; CBL, Cañada Blanca). Biostratigraphically relevant planktonic foraminiferan taxa indicate the MPl3 biozone (Zanclean) for the whole synthem SP1. Vertical scale exaggerated.



@ 2018 The Authors. Sedimentology published by John Wiley & Sons Ltd on behalf of International Association of Sedimentologists, Sedimentology, **66**, 1486–1530

Quaternary conglomerates, and the transition from SP0 to SP1 is not exposed. An angular, erosive unconformity is inferred because of the different strike and dip of the two synthems and a conspicuous shift in benthic and planktonic foraminiferal assemblages from shallow-water to a relatively deep-water, offshore environment between the top of SP0 and the base of SP1. This unconformity crops out in a section northeast of Castillo de Terreros (Montenat *et al.*, 1978) (Fig. S1).

Synthem SP1 consists of a succession of clinobedded units that prograded over a distance of about 2 km starting from the hillock of Cabezo Alto across the area of Cañada Brusca and the Cuatro Calas coves (Fig. 3D). In SP1, clinoforms have a strike of N57°E with a variable dip (a few degrees to over 14°SE) along a northwest/south-east transect. The unconformity between SP1 and SP2 eroded part of the upper interval of SP1, which is either missing on the surface or covered by colluvial deposits. The uppermost part of SP1 crops out again, however, in the Cuatro Calas coves sector (Fig. 3C); there, the top of SP1 is also truncated and overlain by Quaternary conglomerates. The SP2 synthem was described and interpreted as a wave-dominated Gilbert-type delta system (Dabrio et al., 1991): SP2 is also truncated at the top by an unconformity and covered by Quaternary marine and terrestrial units, one of which has been dated to the oxygen isotopic stage 5e based on the occurrence of the gastropod Persististrombus latus (Bardají et al., 2001).

Biostratigraphy

The co-occurrence of *Globorotalia puncticulata* and *G. margaritae* from the base to the top of the synthem SP1 (Fig. 3D) indicates that it was deposited entirely during the MPl3 planktonic foraminiferal biozone of the Mediterranean Pliocene (4.52 to 3.81 Myr) (Iaccarino *et al.*, 2007; Violanti, 2012; Corbí & Soria, 2016). Because of truncation at the base and the top of the synthem, the exact duration of SP1 is uncertain, but must be <700 kyr.

MATERIAL AND METHODS

Fluvial incision has revealed laterally continuous outcrops oriented subparallel and subperpendicular to the depositional strike that enabled the stratal geometries and stacking patterns to be studied. Clinoforms and clinothems were mapped using outcrop panoramic photomosaics while stratigraphic contacts and facies were checked in the field. Two main sections (Figs 3C, 3D and 4), 44 m thick (Cabezo Alto) and 77 m thick (Cañada Blanca), were logged in detail, for lithology, sedimentary structures, macrofossil composition, biofabrics and ichnoassemblages to evaluate the vertical variation and stacking of facies. These sections were complemented by smaller sections to show details of stratigraphic features. The macrofauna was identified to species level whenever possible, except for most bryozoans, for which only the zooarial morphology was noted. The abundance of macrofaunal taxa was estimated in the field by distinguishing between dominant (26 to 100%), common (11 to 25%) and rare (1 to 10%) categories. This qualitative approach was conducted by visually inspecting each sampling site for 30 min (cf. time-picking of Ceregato et al., 2007). Skeletal concentrations were described using qualitative criteria (Kidwell et al., 1986), while biofabrics follow the semi-quantitative charts of Kidwell & Holland (1991). Macroscopic descriptions of lithofacies were complemented with representative thin sections. Some bulk samples of uncemented sediment were sieved through 500 µm, 125 µm and 63 µm meshes to explore qualitatively the content of benthic and planktonic foraminifera in the 125 µm fraction, to aid in a palaeoenvironmental interpretation and biostratigraphic characterization of the studied synthem. For 26 samples of the Cabezo Alto section, >200 benthic foraminifera were identified and counted. Taxa with >3% proportional abundance are reported.

Magnetic susceptibility, a proxy of terrigenous input (Davies *et al.*, 2013), was measured in the field, with a SM-20 magnetic susceptibility meter (Gf Instruments, Brno-Medlénky, Czechia) for the Cabezo Alto (34 sampling sites) and Cañada Blanca (68 sampling sites) sections. Five to six replicate measurements per sampling site (*ca* 1 sec measuring time) were taken on flat rock surfaces, and the mean value reported.

Carbonate content was quantified at the Institute of Geography and Regional Research (University of Vienna) with a Scheibler calcimeter for 34 samples in the Cabezo Alto section and 48 samples at the Cañada Blanca section. The procedure specified in ISO 10693:1995 has been followed (ÖNORM L 1084, 2006).

Glauconite maturity has been categorized into four stages, based on the K_2O content (Amorosi

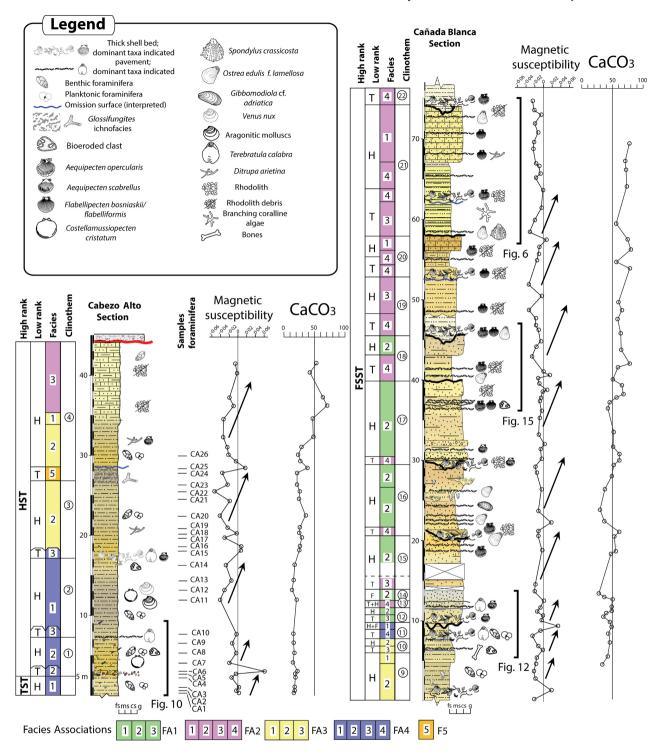


Fig. 4. Stratigraphic logs of the CA (clinothems 1 to 4) and CBL (clinothems 9 to 22) sections. The interpreted systems tracts of the high rank and low rank cycles are included, the latter with abbreviated letter codes; T (transgressive), H (highstand), F (falling stage) and L (lowstand). Numbers indicate the facies types of four facies associations (FA), the latter noted by colour code. The position of benthic foraminifera samples from the CA section is indicated. Skeletal concentrations were simplified to pavements and thick shell beds (dominant taxa indicated by the corresponding icon in the legend). Magnetic susceptibility and carbonate content trends are included. Possible cyclicity indicated by arrows. For a magnified zoom view of the interval including clinothems 9 to 14, see Fig. 12. TST or T, transgressive systems tract; FSST or F, falling stage systems tract; HST or H, highstand systems tract.

et al., 2007; Amorosi, 2012): (i) nascent ($K_2O = 2$ to 4%); (ii) slightly evolved ($K_2O = 4$ to 6%); (iii) evolved ($K_2O = 6$ to 8%); and (iv) highly evolved ($K_2O > 8\%$). Glauconite K_2O content and colour are correlated: nascent to slightly evolved glauconite is light green - yellowish, mature glauconite is dark green. Glauconite composition was examined in one sample to determine its maturity. About 80 to 100 grains were picked from the 125 to 500 µm fraction, embedded in resin and polished on a slide. Glauconite analyses were performed at the Department of Lithospheric Research (University of Vienna) using a Cameca SXFive FE Electron Probe Microanalyzer (EPMA; CAMECA, Gennevilliers Cedex, France) equipped with five wavelength-dispersive and one energy-dispersive spectrometers. Well-characterized homogeneous natural and synthetic minerals were used as standards. All analyses were performed at 15 kV accelerating voltage and 20 nA beam current. Due to the K migration a defocused beam with 5 μ m diameter and 10 sec counting time on peak position were used. For matrix corrections, the PAP method (Pouchou & Pichoir, 1991) was applied to all acquired data. The relative error of the laboratory internal standard is below 1%.

DESCRIPTION OF FACIES

Four main facies associations and one facies were recognized in the studied synthem. These are described in detail in Tables 1 to 4. Facies distributions are shown in stratigraphic logs and outcrop photomosaics to highlight vertical and lateral changes. In general, the facies grade into one another along a proximal-distal gradient.

Facies Association 1

The common feature of Facies Association 1 (FA1) is the occurrence of coarse-grained siliciclastics. Three facies are distinguished based on sorting, carbonate matrix and packing of macroinvertebrates.

Coarse-grained friable sandstone - F1.1

This facies was observed in only two clinothems of the Cañada Brusca W area. It consists of friable sandstone composed of well-sorted, coarse, angular grains (mainly of quartz and schists) (Fig. 5A and B). This sandstone is poorly cemented and pervasively bioturbated, therefore no physical sedimentary structures are preserved. In proximal parts it displays an intensely bioturbated ichnofabric dominated by vertically oriented *Macaronichnus* and subsidiary *Ophiomorpha* (Fig. 5A and D to H). It yields abraded and fragmented microfossils in low abundance, including ostracods (for example, *Aurila*) and benthic foraminifera, most notably *Elphidium crispum* and *Ammonia inflata* (Table 1).

Hybrid rhodolithic sandstone – F1.2

This facies mainly occurs in the Cañada Blanca section and the Cañada Brusca W sectors (Fig. 5I and J), in more distal positions than F1.1. It consists of poorly sorted coarse sandstone with a carbonate matrix. Granule-sized debris of coralline red algae is characteristic, albeit in varying proportions. The fabric in general is massive; locally, well-defined trace fossils are identifiable (Table 1).

Shell-rich hybrid sandstone – F1.3

This facies occurs in the Cañada Blanca section (clinothem 12). The matrix resembles that of F1.2 but it is distinguished by thick (>1 m), densely packed skeletal concentrations dominated by pectinids (*Aequipecten scabrellus*). It also displays a complex biofabric, with large gutter casts infilled with pectinids, and overlies an irregular erosive surface.

Interpretation of Facies Association 1

The well-sorted and winnowed texture of the coarse sands, selectively enriched in detrital quartz (Fig. 5B), suggests proximal environments affected by tidal and wave currents above the fair-weather wave base (Blomeier et al., 2013). This interpretation is supported by the lateral facies change, in which beds displaying proximal facies F1.1 evolve distally into poorly-sorted and unwinnowed coarse sandstone facies F1.2 (Fig. 5I and J). The association of Ophiomorpha and dominant Macaronichnus in similar lithofacies (Fig. 5D to F) has been interpreted as either foreshore or upper shoreface environments (Frébourg et al., 2012; Mayoral et al., 2013; Uchman et al., 2016). This is compatible with the impoverished benthic foraminiferal assemblage, with the poorly preserved shallow shelf species Elphidium crispum and Ammonia inflata (Sgarrella & Moncharmont Zei, 1993; Fiorini & Vaiani, 2001; Rasmussen, 2005). The low species richness, abundance and high taphonomic alteration of these microfossils can be interpreted as an indication of onshore transportation (Davaud & Septfontaine, 1995). The dominance of *Flabellipecten bosniaskii* in some patches of facies F1.2 (Table 1) is consistent with proximal sandy environments (Aguirre *et al.*, 1996). The lack of physical sedimentary structures is most probably due to thorough bioturbation and/or cryptobioturbation (Pemberton *et al.*, 2008).

Facies Association 2

The main characteristic of Facies Association 2 (FA2) is the fine-grained carbonate-rich matrix (CaCO₃ ca 40 to 80%) (Fig. 4) and the frequent presence of coralline algae, either in the form of complete rhodoliths or rhodolith debris.

Calcarenite – F2.1

In contrast to other facies, this was found only in the upper two clinothems (Fig. 6A and B). The coarse-grained, well-sorted fabric is similar to F1.1 but is composed of carbonate lithoclasts. Small casts, probably of comminuted aragonitic shells, are visible. This facies is locally crudely stratified and can contain pavements of *Flabellipecten* and *Ostrea* (Table 2; Fig. 6). It has variable proportions of rhodolith debris and is pervasively bioturbated, with poorly defined trace fossils, except for intervals with welldefined *Thalassinoides* (Fig. 6B).

Hybrid rhodolithic calcirudite – F2.2

This facies only occurs locally, associated with F2.3. It consists of calcirudite mostly composed of rhodolithic debris and pectinids. It is often found infilling pods (like the ray pit trace *Piscichnus waitemata*). In clinothem 8, it forms a wedge, laterally interdigitating with facies F3.1.

Hybrid rhodolithic floatstone - F2.3

This facies is characteristic of the whole study area. The matrix consists of fine-grained siliciclastic material and micrite in variable proportions (up to 80% carbonate content). The dominant bioclastic material is rhodolith debris, which varies from coarse-grained to gravel size, but complete rhodoliths also occur and one locality exhibits pavements (Fig. 7). It is pervasively bioturbated with variable ichnoassemblages (Table 2); hence only one example of swaley cross-stratification (SCS) has been identified (Fig. 5K). In clinothem 21, however, it displays a crude stratification, forming tabular beds about 30 to 40 cm thick. The most characteristic macroinvertebrates are *Clypeaster* cf. *aegyptia*cus (often as complete tests), *Spondylus crassicosta* (often articulated), *Ostrea edulis* f. *lamellosa* and *Gigantopecten latissimus* (juveniles and adults). In some samples, coralline algae attributable to lithophylloid and melobesioid taxa were identified (Fig. 7D to F).

Shell-rich hybrid rhodolithic floatstone – F2.4

This is similar to F2.3 but contains densely packed concentrations of pectinids (*Aequipecten opercularis*) and rhodoliths and locally also *Ostrea* and *Spondylus*. This facies usually forms very thick (several metres) beds, often overlying an erosive or irregular surface. Coralline algae are sometimes present as rhodoliths or represented by small proportions of rhodolith debris.

Interpretation of Facies Association 2

The well-sorted, winnowed texture and coarse grain-size of F2.1, together with the dominance of Flabellipecten and Ostrea, points to highenergy proximal environments (Aguirre et al., 1996; Blomeier et al., 2013). The reduced grainsize of siliciclastics in F2.3 and F2.4 points to lower energy levels compared to FA1. The abundance of rhodoliths (Fig. 7) suggests background low-moderate energy conditions, good oxygenation, low sedimentation rates and low turbidity enabling suitable light penetration; the assemlithophylloids blage of melobesioids and (Fig. 7D to F) suggests depths in the order of several tens of metres (Aguirre et al., 2012, 2017). Moreover, the characteristic macroinvertebrate species in this facies (Table 2; Fig. 5A) are common in shoreface environments (Malatesta, 1974; Ben Moussa, 1994; Mancosu & Nebelsick, 2017).

Swaley cross stratification (Fig. 5K) indicates storm deposition events (e.g. Myrow, 2005) in the offshore transitional zone (Dumas & Arnott, 2006). The occurrence of sporadic densely packed lenticular shell beds (Fig. 5), probably the product of 'cut and fill' structures, also points to major storm events (Zecchin et al., 2017). The ichnoassemblage of F2.3 (Ophiomorpha nodosa, Skolithos linearis and Planolites *montanus*) (Table 2), combined with the features discussed above, is interpreted here to indicate an opportunistic response associated with storms or other high-energy disturbances (Pemberton et al., 1992; Gani et al., 2009; Buatois et al., 2015), although individual ichnotaxa can occur under normal marine conditions. In the first scenario, Palaeophycus can be characteristic

	Interpretation	Ichnofabrics with Ophiomorpha and F. bosniaskii indicate an upper shoreface. The Ophiomorpha- Macaronichnus ichnofabric, combined with the coarse- grained, well-winnowed sands, has been documented from upper-shoreface to foreshore settings. Microfossils are scarce and poorly preserved. Assem- blage dominated by Elphidium crispum and Ammonia inflata. Subordinate taxa include: <i>Cibicidoides lobatulus,</i> <i>Neoconorbina terquemi,</i> <i>Reussella spinulosa</i> and <i>Spiroplectamina saggitula.</i> These taxa are typical of shallow water environments (Rasmussen, 2005)	This facies occurs in the top set, representing the middle shoreface. During forced regression, siliciclastic grains are transported down the foreset, mixing with reworked carbonate mud and bioclasts
	Biofabric	Barren to dispersed. In more distal parts there might be patches with densely packed <i>Flabellipecten</i> valves	Dispersed to loosely packed
	Macrofossils and taphonomy	Strongly dominated by disarticulated, slightly fragmented valves of <i>Flabel-</i> <i>lipecten bosniaskii</i> . Subordinate articulated <i>Spondylus crassicosta</i> ; fragmented <i>Ostrea edulis</i> , scarce rhodoliths, rare <i>Aequipecten</i> <i>scabrellus</i>	Occasional small aragonitic molluscs preserved as stein-kerns (shell hash). Macro-fossils scarce: disarticulated, abraded and bioeroded (<i>Entobia</i> isp.) shells of the dominant taxa <i>F. bosni-</i> <i>askii</i> and <i>A. scabrellus</i> . Rare <i>Pecten</i> <i>jacobaeus</i> . Complete rhodoliths occur rarely dis-persed in the matrix. The most distal subfacies types contain steinkerns of <i>Bulla</i> sp. are rare. Abraded small fragments of <i>Clypeaster</i> cf. <i>aegyptiacus</i> are common. Rare, nodular, massive zooaria of Celleporar- ian bryozoans. Tubes of <i>Ditrupa</i>
	Ichnology	Intense bioturbation possibly responsi- ble for the massive fabric. Only patches with preserved burrows of <i>Ophiomorpha</i> (BI = 3 to 6) associ- ated with subverti- cally oriented <i>Macaronichnus</i> isp. traces. Low ichn- odiversity	Intense bioturbation possibly responsi- ble for the massive fabric. Burrows rarely preserved; attributable to <i>Ophiomorpha</i> and <i>Thalassinoides</i> <i>paradoxicus</i> . BI = 1 to 3
-	Sedi- mentary structure	Massive fabric	Massive fabric
c	Lithology	Coarse-grained, friable sands; moderately well- sorted; angulose grains, mainly of quartz, subordi- nately of schists and mica. Slightly cemented by sparite grains. Highly porous	Hybrid grainstone and coarse-grained sand, poorly sorted (siliciclastic grains similar to those of F1.1). Small may be abundant. Poorly cemented; porous. This subfa- cies encompasses transitional types where the grain size of siliciclastic grains and propor-
	Facies	F1.1	F1.2

© 2018 The Authors. *Sedimentology* published by John Wiley & Sons Ltd on behalf of International Association of Sedimentologists, *Sedimentology*, **66**, 1486–1530

Table 1. (continued)

1 anie	ι αυιε τ. (continueα)					
Facies	Facies Lithology	Sedi- mentary structure	Sedi- mentary structure Ichnology	Macrofossils and taphonomy	Biofabric	Interpretation
	proximal–distal gradient			purpureus, Echinocyamus pusillus, Echinolampas sp. Cosmopolitodus hastalis/Isurus oxyrinchus, Sparus sp., Pinna sp. Large acorn barna-cles (Concavus concavus) occasionally encrusting echinoids, large bones, or large oysters in clusters of a few individuals		
F1.3	Matrix similar to F1.2 but rich in pectinids	Massive fabric	May contain poorly defined traces attri- butable to <i>Thalassi-</i> <i>noides</i> isp	Dominated by diarticulated <i>Aequipec-</i> <i>ten scabrellus</i> , often complete valves. Different degrees of encrustation. Low bioerosion. Additional subsidiary taxa include <i>Cubitostrea frondosa</i> and Spondylus crassicosta	Densely packed, often infilling small channel- like structures, gutter casts and pods	Concentration of shoreface shells by storm-reworking and winnowing during forced regression. This facies is found only in clinothem 12 at the CBL section

Shell bed cycles and delta-scale clinoforms 1497

of the fair-weather assemblage (Pemberton *et al.*, 1992). Finally, the rhodolith-pectinid rudstone infilling *Piscichnus* traces suggests trapping in burrows by passive filling when coarser particles are entrained during storm traction-transport (Wanless *et al.*, 1988; Zuschin & Stanton, 2002; Yesares-García & Aguirre, 2004).

The complex biofabric of thick, densely packed skeletal concentrations (facies F2.4) overlying erosive surfaces, together with the observation that they overlie FA1 (Fig. 5C to E) or F2.1 (Fig. 6), suggests that this facies formed under conditions of sediment bypass or starvation, promoting the amalgamation of event beds during transgressive phases (Kidwell, 1991; Abbott, 1997; Dattilo et al., 2008; Zecchin et al., 2017). They are therefore interpreted as onlap shell beds in line with conclusions drawn by Kidwell (1991) and Zecchin et al. (2017) elsewhere. The absence of physical sedimentary structures is interpreted here to be a result of thorough bioturbation. According to Zecchin (2007), this trait is typical of sheltered embayments.

Facies Association 3

The characteristic feature of Facies Association 3 (FA3) is the occurrence of the serpulid polychaete *Ditrupa arietina* in a fine-grained hybrid matrix. The carbonate content varies between about 30% and 50% (Fig. 4).

Hybrid packstone with Ditrupa and rhodolith debris – F3.1

Facies F3.1 is transitional between Facies Associations 2 and 3. It consists of hybrid finegrained packstone to grainstone with small fragments of rhodolith debris. The main feature is the much smaller proportion of rhodolith debris compared to FA2. Locally it contains *Ditrupa*, pectinids or fragments of adeoniform zooaria (*Schizoretepora* sp.). Because of the high carbonate content (*ca* 50% CaCO₃), cementation locally defines beds varying from 30 to 40 cm to over 1 m in thickness. The fabric is massive.

Hybrid packstone with Ditrupa – F3.2

This is the most characteristic facies of FA3. *Ditrupa* is the dominant macroinvertebrate, often passively infilling pods (Fig. 8A) or forming loosely to densely packed concentrations. The grain-size of terrigenous particles is fine-grained and poorly sorted. *Macaronichnus – Teichichnus* and other traces are characteristic (Table 3). The bedding is completely disrupted by

Interpretation	High-energy shallow-water environment (upper shore- face). The pavements with convex-up shells are similar to wave/current-winnowed shell bed taphofacies of Hendy <i>et al.</i> (2006)	This facies occurs in the topset, often passively infill- ing <i>Piscichnus waitemata</i> traces. It also occurs as lenses in the upper portion of the foreset during forced regression, resulting from reworking and differential winnowing of fines under high-energy conditions, probably storms	This facies is typical of the outer topset (lower shore- face). Some samples contain <i>Elphidium</i> sp. (thin sec- tions) and <i>Planorbulina</i> <i>mediterranensis</i> (encrusting pectinids). A qualitative sample additionally con- tained <i>Biasterigerina planor-</i> <i>bis, Cibicidoides lobatulus,</i> <i>Rosalina bradyi,</i> typical of inner shelf vegetated, sandy detritic bottoms (Sgarrella & Moncharmont Zei, 1993; Rasmussen, 2005). SCS suggests storm events in the
Biofabric	Molluscs occur in thin, densely packed pavements; convex-up orienta- tion. Echinoids occur dispersed. The biofabric is otherwise dispersed	Loosely packed	Dispersed to loosely-packed. Except for pods and lenses with densely packed bioclast concentra- tions. Shell concen- trations with a complex internal structure, random orientation of valves, occasionally with the bedding plane, either con-
Macrofossils and taphonomy	Dominated by complete, mostly disarticulated, com- plete valves in paucispecific beds. Either dominated by <i>Fla- bellipecten flabelliformis</i> or <i>Ostrea edulis</i> . Complete, rare <i>Ova canalifera, Clypeaster</i> cf. <i>aegyptiacus, Hinnites crispus</i> , and sparse rhodolith debris and/or complete rhodoliths; <i>Ditrupa</i> tubes may also occur	Dominated by small fragments of rhodoliths (rhodolith debris) and disarticulated, complete pectinids. <i>A. scabrellus</i> , common. Rare <i>Gigantopecten latissimus</i> , <i>Pecten jacobaeus, Gibbomodi-</i> <i>ola cf. adriatica, Talochamys</i> <i>multistriata</i> . Rare steinkerns of gastropods; rare epitoniid gastropods. Locally common <i>D. arietina</i>	Dominated by rhodolith debris to complete rhodoliths. Disar- ticulated but complete A. scabrellus is frequent to abundant. Characteristic taxa are scarce S. crassicosta (often articulated); disarticulated, bioeroded Gigantopecten latis- simus; rare Calpensia nobilis bryoliths; large disarticulated, bioeroded Ostrea edulis; frag- ments of C. cf. aegyptiacus (seldom complete tests). Scarce P. jacobaeus, F. bosni- askii, Eucidaris desmoulinsi (spines and disarticulated
Ichnology	Dominated by indistinct mottling. Well-defined <i>Thalassinoides</i> occur patchily. BI = 4 to 5	Discrete traces (BI = 1 to 2). Passively infilled with mud, vertical burrows dominate (<i>Skolithos</i> isp., <i>Ophiomorpha</i> isp.)	Variable intensity of bioturbation. BI = 1 to 5. Normally highly biotur- bated. <i>Piscichnus</i> <i>waitemata</i> common in the first clinothems. Thalassinoides dominates the ichnofab- rics in some clinothems. In others, <i>Ophiomorpha</i> <i>nodosa</i> and <i>Planolites</i> <i>montanus</i> or ? <i>Astero-</i> <i>soma</i> isp. cf. <i>ludwigae</i> dominate, with subordi- nate <i>Palaeophycus tubu-</i> <i>laris, Skolithos linearis.</i>
Sedi- mentary structure	Massive to crudely stratified in decimetre thick beds	Massive fabric	Massive fabric. Rare SCS
Lithology	Coarse-grained calcarenite	Hybrid rhodo lithic calcarenite/ calcirudite	Hybrid rhodolith debris floatstone. Matrix of fine- grained mixed siliciclastic sand (poorly sorted) and carbonate mud
Facies	F2.1	F2.2	F2.3

 Table 2.
 Main sedimentological and palaeontological features of Facies Association 2.

© 2018 The Authors. *Sedimentology* published by John Wiley & Sons Ltd on behalf of International Association of Sedimentologists, *Sedimentology*, **66**, 1486–1530

Facies	Lithology	Sedi- mentary structure	Ichnology	Macrofossils and taphonomy	Biofabric	Interpretation
			Sporadic Diplocraterion parallelum, Cylindrich- nus concentricus. Some intervals are exclusively dominated by Thalassi- noides isp.	ambulacral plates), Schizechi- nus serialis, Spatangus pur- pureus, Arbacina romana. Large shells are heavily bio- eroded (most common traces are Entobia isp., subordinately Caulostrepsis taeniola and Maeandropolydora isp.)	cave-up or convex- up. Frequent examples of examples of cation patterns (concave-up verti- cal stacking), rounded floating granules and clasts, and pod concentra- tions. In general, valves complete, disarticulated (except for <i>Spondy- lus crassicosta</i>)	OTZ. The densely packed lens-like skeletal concentra- tions are interpreted as shelly tempestites
F2.4	Shell-rich hybrid rhodolithic float- stone. Matrix as in F2.3	fabric	Indistinct mottling in massive matrix	Dominated by disarticulated, complete to fragmented molluscs: Aequipecten, Flabel- lipecten or Ostrea and Spondylus; complete rhodo- liths occasionally abundant. Additional uncommon to rare taxa may include bone frag- ments, steinkerns of gas- tropods, large acorn barnacles, menbraniporiform zooaria encrusting shells, massive celleporarian zooaria, <i>Pecten</i> <i>latobaeus, Gigantopecten</i> <i>latobaeus, Gigantopecten</i> <i>latissimus, vermitid gas-</i> tropods, <i>Flabellum</i> sp., <i>Cubitostrea frondosa, Hyotissa</i> sp., <i>Eucidaris desmoulinsi</i> plates and spines and mostly disarticulated <i>Terebratula.</i> Large shells heavily bioeroded (mostly <i>Entobia</i> isp.)	Thick beds (up to 2 to 3 m), with den- sely packed skeletal concentrations with concordant to chaotic orientation	When this facies overlies F2.1 or F1.2 through an ero- sive surface, it is interpreted as a low rank onlap shell bed formed under low sedi- mentation rates, and subject to multi-episodic biotic and hydraulic reworking

@ 2018 The Authors. *Sedimentology* published by John Wiley & Sons Ltd on behalf of International Association of Sedimentologists, *Sedimentology*, **66**, 1486–1530

Table 2. (continued)

Soli- Interpretation Soli- structure Interpretation F3.1 Bybrid pack structure Exhology Biodutic Interpretation F3.1 Bybrid pack structure Macrobines Biodutic Interpretation F3.1 Bybrid pack storofgenisation Interpretation Interpretation Interpretation F3.1 Bybrid pack Macrobines Biodutic Interpretation and medium: tics Some On observation Interpretation 30 to 50 cm O nodeser traces Dispersed Interpretation 30 to 50 cm O nodeser traces Dispersed Interpretation 30 to 50 cm O nodeser traces Dispersed Dispersed 30 to 50 cm O nodeser traces Dispersed Dispersed 30 to 50 cm O nodeser traces Dispersed Dispersed 30 to 50 cm D nodeser traces Dispersed Dispersed 30 to 50 cm D nodeser traces Dispersed Dispersed 30 to 50 cm D nodeser traces Dinononoc Dispersed	l'able 3.	Main sedimentolo	gıcal and palaeonto	Main sedimentological and palaeontological features of Facies Association 3.	es Association 3.		
Massive fab. Poorly bioturbated moting. Small thodolith frag. Dispersed to and than in previous stratified beds sionally, isolated stratified beds sionally, isolated and than in previous and stratified beds into stratified beds along the sionally, isolated and than in previous and software ments of adeontions. Frag- ments of adeontions by accom colonies (Schizore- tion, A. scabrellus, rate p. jacobaeus, C. fron- dost, acom barnacles Dispersed to loosely packed and than interview providentified taal, the into ad other into ad other into. A scabrellus, rate of ad ad ad other into adout into		Lithology	Sedi- mentary structure	Ichnology	Macrofossils and taphonomy	Biofabric	Interpretation
Massive fabricProximal-distal gra- dient with bioturba- dient with bioturba- tion intensity and ichnodiversityMost characteristic in the oldest clinothems: $D. ari-$ etima, often infilling pods. In distal sites a pods. In distal sites a increasing distally. Poximal (BI = 1): blaren or rare iso- plete, mainly disarticu- lated $O.$ nodosa.Most characteristic in the within clinothem, except for pod con- except for pod con- barren or rare iso- plete, mainly disarticu- lated $O.$ nodosa.Most characteristic assem- blage can include com- blage can include com- blated tests/valves, some- Middle (BI = 1 to 3)Most characteristic assem- blated tests/valves, some- middle (BI = 1 to 3)Most characteristic assem- blated tests/valves, some- middle (BI = 1 to 3)Macaronichnus seg- regatis - Palaeophy- dosa, PlanolitesZoons, cirripedes or ser pulds, good preservation of ornamental details: subordinate $O.$ no A scabrellus, $T.$ multis- dosa, PlanolitesA. scabrellus, $T.$ multis- dosa, planolitesMotanus, randrare flexopectenFlexopectenflexuosus,		Hybrid pack- stone/grainstone and medium- sized siliciclastic sand	Massive fab- ric. Some- times crudely stratified beds 30 to 50 cm thick		Small rhodolith frag- ments rather less abum- dant than in previous facies. Macrofossils scarce to common: frag- ments of adeoniform bry- ozoan colonies (<i>Schizore-</i> <i>tepora</i> sp. and other unidentified taxa), <i>D. ari-</i> <i>etina</i> , <i>A. scabrellus</i> , rare <i>P. jacobaeus</i> , <i>C. fron-</i> <i>dosa</i> , acorn barnacles	Dispersed to loosely packed	This facies occurs in the upper foreset close to the rollover zone during highstand. A qual- itative micropalaeontological sample contained scarce fora- minifera, with dominant <i>Bias-</i> <i>terigerina planorbis</i> , <i>Elphidium</i> <i>crispum</i> , <i>Cibicides refulgens</i> ; subordinate <i>Dentalina</i> sp., <i>Uvi-</i> <i>gerina bononiensis</i> , <i>Hanzawaia</i> <i>boueana</i> , <i>Cibicidoides lobatu-</i> <i>lus</i> ; very rare planktonics: <i>Globorotalia puncticulata</i> , <i>Glo-</i> <i>bigerina bulloides</i> . The forami- <i>ingerina bulloides</i> . The forami- <i>bigerina and Hanzawaia</i> indi- organic-rich muddy substrates (Rasmusen, 2005). This facies is transitional to F2.3 proxi- mally and F3.2 distally
		Hybrid pack- stone-fine- grained sand	Massive fabric	Proximal–distal gra- dient with bioturba- tion intensity and ichnodiversity increasing distally. Poximal (BI = 1): barren or rare iso- lated O . nodosa. Middle (BI = 1 to 3) Macaronichnus seg- regatis – Palaeophy- cus heberti, with subordinate O . no dosa, Planolites montanus, rare	Most characteristic in the oldest clinothems: <i>D. ari-</i> <i>etina</i> , often infilling pods. In distal sites a diverse calcitic assem- blage can include com- plete, mainly disarticu- lated tests/valves, some- times encrusted by bry- ozoans, cirripedes or ser pulids, good preservation of ornamental details: <i>A. scabrellus, T. multis-</i> <i>triata, Hinnites crispus,</i> <i>Flexopecten flexuosus,</i>	Loosely packed within clinothem, except for pod con- centrations, often of <i>Ditrupa</i>	High sedimentation rates due to frequent siltation events and storm induced high-density gravity flows, in the foreset. Episodically organic rich sub- strates trigger opportunistic responses from taxa like <i>Ditrupa arietina</i> , and benthic foraminifera like <i>Cassidulina</i> <i>carinata</i> , <i>Bolivina</i> spp., <i>Bulim</i> <i>ina aculeata</i> , <i>Globocassidulina</i> <i>carinata</i> , <i>Bolivina</i> spp., <i>Bulim</i> <i>ina aculeata</i> , <i>Globocassidulina</i> <i>carinata</i> , <i>Bolivina</i> spp., <i>Bulim</i> <i>ina aculeata</i> , <i>Globocassidulina</i> <i>carinata</i> , bioturbated level of siltation distally favour more densely bioturbated ichnofab- rics

 Table 3.
 Main sedimentological and palaeontological features of Facies Association 3.

© 2018 The Authors. *Sedimentology* published by John Wiley & Sons Ltd on behalf of International Association of Sedimentologists, *Sedimentology*, **66**, 1486–1530

Facies	Lithology	Sedi- mentary structure	Ichnology	Macrofossils and taphonomy	Biofabric	Interpretation
			Cylindrichnus concentricus, Palaeophycus tubu- laris. Distal (BI = 5 to 6): complex tier- ing, dominated by indistinct mottling. Discrete burrows dominated by <i>M. segregatis</i> , sub- ordinately by <i>Teichichnus rectus</i> and unidentified, meniscate, back filled traces (? <i>Scoli-</i> <i>cia</i> isp.). Occa- sional traces: <i>C. concentricus</i> , <i>Diplocraterion</i> isp., <i>Scalichnus</i> isp. cf. <i>sursumdeorsum</i> , and rare isolated tubes of <i>Schaub-</i> <i>cylindrichnus coro-</i> <i>nus</i>	Limaria tuberculata, Gibbomodiola cf. adriat- ica, Pinna sp., Anomia ephippium, Cubitostrea frondosa, Scalina bronni, Epitonium frondicu- loides, Epitonium clathrus, Cirsotrema a lamellosa, Cirsotrema pumiceum, Stenorhytis retusa, Concavus con- cavus, Solidobalanus - mylensis, A. opercularis, Costellamussiopecten cavus, Solidobalanus - mylensis, A. opercularis, Costellamussiopecten con- cavus, Solidobalanus - mylensis, A. opercularis, Costellamussiopecten con- cavus, Solidobalanus - mylensis, A. opercularis, Costellamussiopecten ficamus vinculari- iform bivalves: vener- iform bivalves: vener- iform bivalves: vener- iform bivalves: vener- ficatins, F. bosniaskii, G. latissinus		

@ 2018 The Authors. Sedimentology published by John Wiley & Sons Ltd on behalf of International Association of Sedimentologists, Sedimentology, **66**, 1486–1530

Table 3. (continued)

	gs. I by sedi- cimal ensely osive ing by
Interpretation	Typical of foreset settings. Assemblages dominated by suspension feeders interpreted to reflect a decrease in sedi- mentation rates. In proximal settings of this facies, densely packed biofabric and erosive surface may reflect differential winnowing and reworking by storm-induced currents
Ι	
Biofabric	Skeletal concentra- tions can form (ma- trix-supported, den- sely packed Aequi- pecten scabrellus; clast-supported densely packed Gibbomodiola cf. adriatica, Pinna sp. and other aragonitic bivalves), and loosely to densely packed fragments of adeoniform zooaria (Schizoretepora sp.). Nesting and stacking patterns are frequent (con- cave-up vertical stacking). The Gib- bomodiola bed thickens distally (ca 2 m thick) with- out erosive surface at the base or at the top
	sarticu- md well- of gments oaria ip.), or lyes of itic idiary
Macrofossils and taphonomy	Dominated by disarticu- lated, complete and well- preserved valves of <i>A. scabrellus</i> , fragments of adeoniform zooaria (<i>Schizoretepora</i> sp.), or disarticulated valves of <i>Gibbomodiola</i> cf. adriat- ica; other aragonitic bivalves are subsidiary
	antified
Ichnology	No traces identified
ary ture	Massive fabric
Sedi- mentary structure	Mass
Lithology	Shell-rich hybrid packstone
Facies	F13.3

Table 3. (continued)

			Shell bea cycles and delta-scale clinoforms 150
	Interpretation	In general, lower sedimenta- tion rates than in foreset facies. Dominance of dwell- ing burrows point to back- ground stable conditions with occasional high-den- sity gravity flows that deliver outsized floating clasts and allochthonous shells from proximal envi- ronments. These events can trigger the response of deposit feeders (<i>Planolites</i> isp., ? <i>Scolicia</i> isp.)	High rank backlap clast bed (maximum flooding zone). Similar to model III of Kid- well (1985). The bioclasts of species that occur character- istically in FA1 and FA2 are interpreted as allochthnous. These can include highly altered or well-preserved shells, as a result of being entrained in cohesive debris flows
	Biofabric	Packing is barren to dispersed	Dispersing upward packing pattern, matrix- supported densely packed at the base of the paraconglomer- ate, to dispersed packing at the top
	Macrofossils and taphonomy	Paucispecific assemblage domi- nated by complete, disarticulated valves of <i>Costellamussiopecten</i> <i>cristatum</i> . Aragonitic molluscs (<i>Venux nux</i> , <i>Ficus</i> sp.) or solitary corals are dissolved but are preserved as steinkerns. Macroscopic benthic foraminifera are frequent: <i>Pyramidulina rapha- nistrum</i> and keeled <i>Lenticulina</i> spp. (<i>L. calcar</i> , <i>L. cultrata</i> , <i>L.</i> cf. <i>iota</i>)	Most macrofossils are disarticu- lated. Mixture of complete, pristine shells and fragmented, bioeroded and encrusted ones. Characteristic and frequent macroinvertebrate taxa are: <i>Costellamussiopecten</i> <i>cristatum, Venus nux, Aequipecten</i> <i>opercularis, Flabellipecten bosni-</i> <i>askii</i> and <i>Cubitostrea frondosa</i> . The latter three are interpreted as trans- ported from shallower settings and bear frequent encrustation by <i>Planorbulina mediterranensis, Cibi-</i> <i>cidoides lobatulus</i> and bryozoans. Also often bioeroded by clionaid sponges (<i>Entobia</i> isp.). Less fre- quent to rare taxa include: fish ver- tebrae, shark teeth (<i>Cosmopolitodus</i> <i>lastopodes</i> , epitonid gastropodes (<i>Cirsotrema lamellosa</i> , <i>Stenorhytis retusa, Epitonium</i> <i>pseudoscalare</i>), bivalves (<i>Flex</i> <i>opecten flexuosus, Flexopecten</i>
0	Ichnology	Variable intensity of bio- turbation (BI = 1 to 5). Dominance of lined bur rows: <i>Cylindrichna con-</i> <i>centricus</i> , <i>Ophiomorpha</i> <i>nodosa</i> (burrows with a <i>nodosa</i> (burrows with a <i>nodosa</i> (burrows with a <i>nodosa</i> (burrows <i>in earis</i> , <i>Pohiouta</i>), less frequent <i>Schaubcylindrich-</i> <i>nus coronus</i> , <i>Skolithos lin-</i> <i>earis</i> , <i>Palaeophycus tubu-</i> <i>laris</i> . Also <i>Planolites</i> isp., <i>Trichichnus linearis</i> and unidentified meniscate traces (? <i>Scolicia</i> isp.) in some clinothems	Numerous ferriginized subvertical traces and indistinct mottling. Also a similar assemblage as in F4.1
•	Sedi- mentary structure	Massive fabric	Massive fabric
	Lithology	Hybrid pack- stone –fine- grained sand	Paraconglom- erate of float- ing metamor- phic and bio- clasts. Hybrid packstone– fine-grained sand matrix
	Facies	F4.1	년 2.

Table 4. Main sedimentological and palaeontological features of Facies Association 4 and Facies 5.

@ 2018 The Authors. Sedimentology published by John Wiley & Sons Ltd on behalf of International Association of Sedimentologists, Sedimentology, ${\bf 66},$ 1486–1530

Interpretation		Low background sedimenta- tion rates associated with pulses of relative sea rise facilitate development of terebratulid palaeocommu nities. These pavements are interpreted as mixed depos its (within habitat time-aver- aged and census assem blages extirpated by siltation)	The ' <i>Terebratula</i> biostrome' indicates more sustained conditions of low sedimen- tation rates in time, with <i>Glossifungites</i> ichnofacies, higher diversity of bioero- sion traces and brachiopods, and amalgamation of high- density gravity flows reworking and resediment- ing shells. Increased diver- sity of suspension feeder
Biofabric Inte		The terebratulid Low pavements dis tion play variable puls density of indi-faci viduals possibly tere according to a nitio gradient, varying aged from loose to aged densely packed blag in the toesets. silta Clusters of two to four specimens are common	The ' <i>Terebratula</i> The biostrome' dis- biostrome' dis- indi plays variable con- and complex tatic biofabrics: Pack- <i>Glo</i> , ing is loose to high dense. It records sion pod concentra- and tions, imbrica- tions and rew concave-up ver- ing tical stacking, sity gutter casts, and
Macrofossils and taphonomy	glaber, Talochlamys multistriata, Mimachlamys angelonii, Pseu- damussium clavatum, Pecten jaco- baeus, Limaria tuberculata, Neopy cnodonte cochlear), gastropods (Aporrhais sp. cf. uttingeriana, Antisabia sp.), echinoids (ambu- lacral plates and spines of Euci- daris desmoulinsi and other cidar- ids: fragments of Ova canalifera). Rare solitary corals (Flabellum sp.)	Brachiopods occur in discrete levels about 10 to 20 cm thick, almost monospecific (mostly <i>Tere-</i> <i>bratula calabra</i> , and sometimes rare <i>Aphelesia</i> bipartita). More than 50% of specimens are articulated, complete, with well-preserved ornamental details. Barely micro- bioeroded or bioeroded (<i>Podichnus</i> <i>obliquus</i>). Rarely encrusted (<i>Con-</i> <i>cavus concavus</i> , and <i>Monia patelli-</i> <i>formis</i>)	The ' <i>Terebratula</i> biostrome' yields additional species of brachiopods but are rare (<i>Megerlia truncata</i> , <i>Megathiris detruncata</i> , <i>Terebrat- ulina retusa</i> and <i>Aphelesia bipar- tita</i> , <i>Maltaia moysae</i>) or common (<i>Novocrania anomala</i> encrusting <i>Terebratula</i> shells). Mixture of pris- tine and altered shells (disarticu- lated, fragmented, abraded, encrusted and bioeroded). <i>Monia</i> spp. are very abundant, dominating <i>Monia squamma</i> , are always
Ichnology		Indistinct mottling	Glossifungites ichnofacies dominated by Thalassi noides suevicus, with rare Taenidium barretti and Skolithos linearis. Also lined burrows (Skolithos isp. or Ophiomorpha isp.). The 'Terebratula bios- trome' contains a diversity of bioerosion traces with high dominance of Entobia isp., and less frequent Podichnus obliquus,
Sedi- mentary structure		Massive fabric	Massive fabric
Lithology		<i>Terebratula</i> pavements. Hybrid pack- stone – fine- grained sand matrix	<i>Terebratula</i> biostrome. Hybrid pack- stone – fine- grained sand matrix
Facies		开4.3	F4.4

© 2018 The Authors. *Sedimentology* published by John Wiley & Sons Ltd on behalf of International Association of Sedimentologists, *Sedimentology*, **66**, 1486–1530

Table 4. (continued)

	Interpretation	cis- epizoans due to taphonomic ns feedback	sely Formation of stiffgrounds due to sea-floor cementation during low sedimentation rates It develops either at the toesets-bottomsets or at the foresets
	Biofabric	clumps of pris- tine specimens	Barren to loosely packed
	Macrofossils and taphonomy	associated with the 'Terebratula biostrome', found to live encrusting terebratulids. Occurrence of taxa interpreted as transported, most notably <i>Spondylus crassicosta</i> and worn out fragments of <i>Clypeaster</i> . Diverse and common membrani- poriform zooaria	Massive fabric Dominated by dense net- works of unlined burrows, strome, macrofossils are not abun- mostly Thalassinoides sue- mostly Thalassinoides sue- vicus. (BI = 6) Except for the Terebratula bio- dant. It can include pectinids and echinoids (Ova canalifera). The sediment infilling the burrows is similar in composition to the encasing matrix
	Ichnology	Gnathichnus pentax, Centrichnus isp., Renich- nus arcuatus, Caulostrep- sis taeniola, Anellusichnus circularis and Oichnus simplex	ic Dominated by dense net- works of unlined burrows, mostly <i>Thalassinoides sue-</i> vicus. (BI = 6)
	Sedi- mentary structure		Massive fabri
Table 4. (continued)	Facies Lithology		Cemented burrowed hybrid packstone
Table	Facie		F1 5

T

0

Shell bed cycles and delta-scale clinoforms 1505

bioturbation and the fabric is massive. This facies is rich in benthic (Fig. 9) and planktonic foraminifera.

Shell-rich hybrid packstone – F3.3

The matrix, which is similar to F3.1 or F3.2, contains densely packed concentrations of macroinvertebrates, either fragments of adeoniform zooaria, pectinids (*A. scabrellus*), or the mytilid *Gibbomodiola* cf. *adriatica* (Fig. 8B). Pectinids most often occur as disarticulated, but complete valves, preserving the ornamental details. Erosive surfaces were observed only in the proximally positioned localities (*Gibbomodiola and Schizoretepora* beds). Well-preserved acorn barnacles (*Solidobalanus mylensis*), sometimes preserving scutal and tergal plates inside the corona, form clusters on *Aequipecten*.

Interpretation of Facies Association 3

This facies association is dominated by D. arietina, a short-lived, free-living suspension-feeder and opportunist that can attain high densities in fine sands and muddy substrates under high sedimentation rates, high turbidity and unstable conditions (Grémare et al., 1998; Sanfilippo, 1999; Ceregato et al., 2007; Scarponi et al., 2014). The interpreted opportunistic behaviour agrees with its high dominance (Ceregato et al., 2007), as in Pliocene outcrops in the Águilas and the neighboring Cope Basins (Martinell et al., 2012). A review on its ecology by Hartley (2014) emphasizes two explanations for the high densities reported in modern environments, both associated with disturbances: (i) disruption of established benthic communities, enabling successful recruitment of high numbers of Ditrupa larvae; and (ii) post-settlement redistribution by storms and concentration in areas of deposition. It is therefore probable that the paucispecific fossil assemblages dominated by Ditrupa concentrations in FA3 are associated with the action of storms or internal waves. either by redeposition, by opportunistic responses to storm-induced siltation producing organic-rich substrates, or both (Ceregato et al., 2007; Hartley, 2014). The abundance of the benthic foraminifera Cassidulina carinata, Bolivina spp., Bulimina aculeata and Globocassidulina subglobosa (Fig. 9) is consistent with the organic enrichment associated with siltation (Jorissen et al., 2007; Abu-Zied et al., 2008; Goineau et al., 2012; Pérez-Asensio et al., 2017). Ichnoassemblages support the interpretation of high sedimentation rates and nutrient contents,

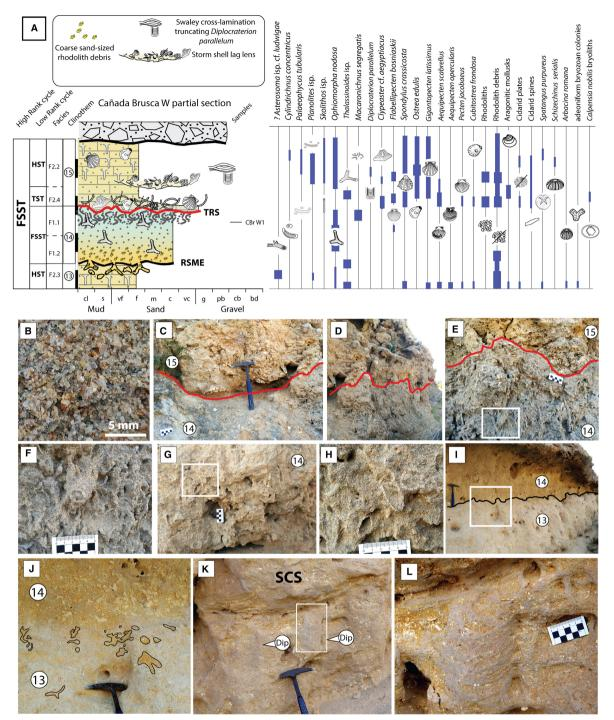


Fig. 5. Stratigraphic motif of low rank cycles from the CBr W sector. (A) Partial stratigraphic log with interpreted systems tracts (both high rank and low rank sequences), facies, clinothems and semi-quantitative abundance of traces and macrofossils. (B) Well-sorted, winnowed, coarse sandstone (F1.1) (clinothem 14). (C) to (E) Contact between clinothems 14 and 15 (red line), interpreted as a low rank transgressive ravinement surface (TRS). The shell bed overlying the TRS (facies F2.4) is interpreted as a low rank onlap shell bed (OSB). (E) Densely bioturbated *Macaronichnus* ichnofabric (clinothem 14). (F) *Ophiomorpha* burrow corresponding to the inset in (E). (G) to (H) *Ophiomorpha* ichnofabric (clinothem 14), *ca* 20 m basinward from the location shown in (C) to (F). (I) Irregular contact between clinothems 13 (facies F2.3) and 14 (black bold line), interpreted as a regressive surface of marine erosion. Hammer for scale is 33 cm long. (J) Detail from inset in (I), showing *Thalassinoides* burrows (*Glossifungites* ichnofacies) passively infilled with material from the base of clinothem 14 (facies 1.2). (K) Swaley-cross stratification (SCS) in facies F2.3, truncating two examples of *Diplocraterion parallelum*. (L) Detail of *D. parallelum* from inset in (K).

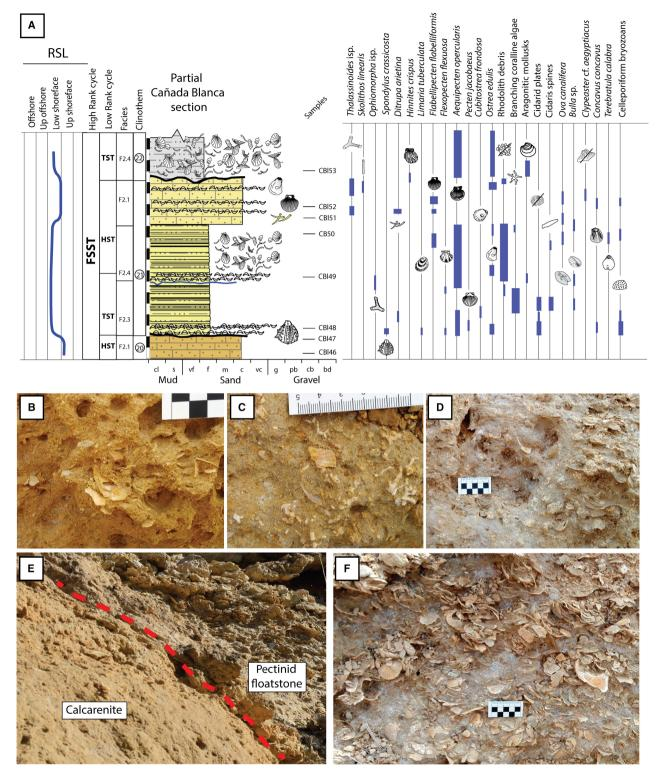


Fig. 6. Partial stratigraphic log of the Cañada Blanca section for clinothems 20 to 22. (A) Example of low rank sequence (clinothem 21). (B) Calcarenite (F2.1) with fragmented molluscs and tubes of *Ditrupa* (top of clinothem 21). (C) Hybrid coralline algal floatstone (F2.3) with branched coralline algae embedded in a fine-grained matrix (lower interval of clinothem 21). (D) Shell-rich rhodolithic floatstone (F2.4) with densely packed pectinids, rhodoliths and subsidiary oysters (middle of clinothem 21), interpreted as a low rank backlap shell bed. (E) Contact (red dashed line) between the calcarenite (top of clinothem 21) and the pectinid floatstone (F2.4) (base of clinothem 22), interpreted as a low rank onlap shell bed. (F) Detail of the pectinid floatstone of clinothem 22.

© 2018 The Authors. *Sedimentology* published by John Wiley & Sons Ltd on behalf of International Association of Sedimentologists, *Sedimentology*, **66**, 1486–1530




Fig. 7. Example of rhodolithic facies (FA2) in clinothem 16 (rollover zone) from the Cañada Brusca W sector. (A) Oblique view to depositional strike of clinothem 16, partially highlighted. (B) Rhodolith pavements in outer topset facies of clinothem 16. (C) Detail of a rhodolith pavement of (B), showing spheroidal growth forms (white arrowhead). Note the fine-grained hybrid carbonate matrix. (D) to (F) Thin sections of samples of FA1–FA2 facies displaying examples of coralline red algae. (D) Uniporate conceptacles of Lithophylloideae (clinothem 18). (E) and (F) Multiporate conceptacles of Melobesioideae (clinothem 17).

although there are variations in a proximal to distal gradient, with increasing ichnodiversity and density of traces towards distal positions. In general, facies F3.2 is dominated by Macaronichnus, which is the product of vagile, detritus-feeding worms (Bromley et al., 2009; Pearson et al., 2013). Such trace fossils are rarely reported from offshore settings (Aguirre et al., 2010; Rodríguez-Tovar & Aguirre, 2014; Giannetti et al., 2018) and their producers cope well with high sedimentation rates (Taylor et al., 2003). In distal positions (the base of the Cañada Blanca section), other common ichnotaxa include Teichichnus rectus, attributed to a deposit-feeder in nutrient-rich sediments, which can re-equilibrate to the sediment-water interface (MacEachern et al., 2012a). The intense bioturbation in distal positions (Table 3), however,

suggests long colonization windows (Buatois *et al.*, 2015) under background fair-weather conditions, because the effects of siltation and/or gravity flows decrease both in intensity and frequency in these settings. The occurrence of the traces *Teichichnus*, *Diplocraterion* and *Scalichnus* in distal F3.2 (Table 3) points to re-equilibration in the aftermath of such sporadic, exceptional events (MacEachern *et al.*, 2012a).

Facies Association 4

The major characteristic of Facies Association 4 (FA4) is the presence of fine-grained hybrid packstone distally and the reduced carbonate content (ca 13 to 40%) (Fig. 4), characteristically dominated either by *Costellamussiopecten* or *Terebratula* (Figs 10B and 11).




Fig. 8. Details of the main features in FA3 and F5. (A) A *Ditrupa* pod concentration in hybrid packstones. (B) Densely packed mollusc concentration (*Gibbomodiola* bed). (C) Contact (red dashed line) between F5 (*Glossifungites* ichnofacies; below red line) and the overlying *Ditrupa* rich friable hybrid packstones (F3.2) at the Cabezo Alto section. (D) *Glossifungites* ichnofacies (F5) with well-developed networks of *Thalassinoides suevicus* (marked 'Tha') in the Cañada Brusca sector.

Hybrid packstone with Costellamussiopecten – F4.1

Facies F4.1 consists of hybrid packstones with poorly sorted fine-grained sands to coarse silts (variable proportions of micrite and sparite depending on the locality). The terrigenous particles comprise angulose grains of quartz, schist and abundant mica flakes. Planktonic and benthic foraminifera (Fig. 9) are abundant, the latter including centimetre-sized tests of Pyramidulina raphanistrum and Lenticulina spp. As in the other facies, the fabric is massive and structureless. Macrofossils, most notably Costellamussiopecten cristatum, occur as dispersed, complete, disarticulated valves (Fig. 10B). The density of identifiable traces varies. Outsized, angular floating clasts of metamorphic material from the basement are very rare (Fig. 10C). Some of them are pebble-sized, rounded and bioeroded black dolostones (Fig. 10D).

Paraconglomerate of outsized floating clasts – F4.2

This facies occurs only at the base of the Cabezo Alto section (clinothem 1) (Fig. 10A). The matrix is similar to that of F4.1. It is characterized by a paraconglomerate of outsized, angular floating clasts and loosely packed to dispersed bioclasts (Fig. 10E). The richness of vertebrates and macroinvertebrates is the highest in the whole study area (including fish vertebrae, elasmobranch teeth, crustacean dactyla, wood remains bioeroded by *Nototeredo* sp., plant detritus and others; Fig. S2). Most shells are disarticulated, consisting of a mixture of pristine, fragmented and bioeroded/encrusted specimens of many species; some of them occur typically in FA1 and FA2 (Table 4; Fig. 10F). This facies is densely bioturbated (mostly indistinct mottling) and the richness of identifiable ichnotaxa is relatively high in comparison to other facies. The density of floating lithoclasts and bioclasts peaks at the base of clinothem 1 and decreases progressively upward (Fig. 10A and F). In the 125 to 500 μ m fraction, yellowish to light-green glauconite grains (often preserved as foraminiferal casts) are frequent.

Terebratula pavements – F4.3

This facies is characteristic of the Cabezo Alto -Cañada Brusca area, where 13 outcrops were identified. They consist of ca 5 to 20 cm thick beds in which brachiopods appear embedded in a fine-grained matrix (Fig. 11A and B). Two outcrops showed two pavements separated by about 20 cm. These are referred to in this study as 'twin pavements' (Fig. 11C). No erosive or planar surfaces, either at the base or at the top of the skeletal concentration, were observed (Fig. 11A, B and G). No normal grading is visible in the matrix; the sediment is indistinguishable from that underlying and overlying the pavements; the shell orientation varies from random to umbo-down; bioclasts are well-preserved and only a few specimens show minor taphonomic alterations: more than 50% of the

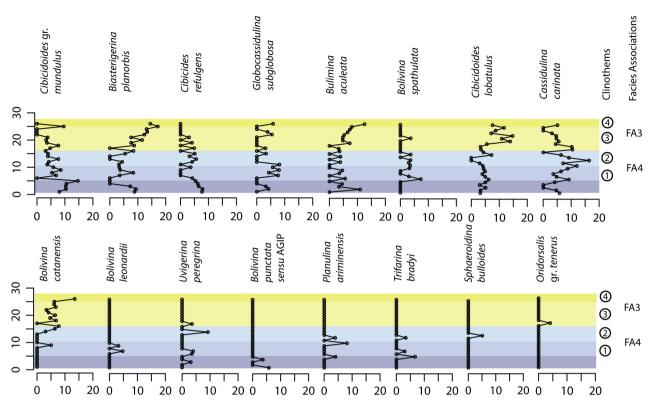


Fig. 9. Most abundant benthic foraminifera from the Cabezo Alto section in 26 samples encompassing FA4 and FA3. The position of the samples in the stratigraphic log is indicated in Fig. 4. Only peaks >3% are represented. Blue indicates FA4 (different grades for each clinothem) and yellow FA3.

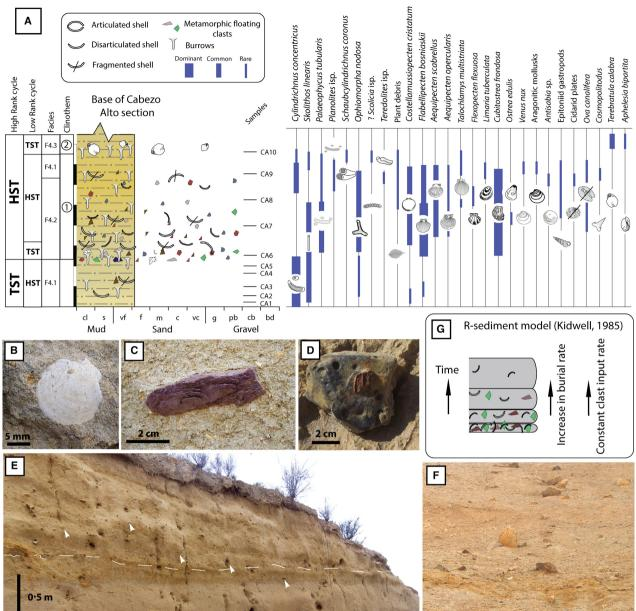
specimens are articulated. Some pavements yield small juveniles. The packing of specimens is variable, from dense in the centre to loose towards distal and proximal positions of the pavement (Fig. 11G). In some cases, disrupted biological clumping occurs (Fig. 11B and F). All of the pavements studied yield yellowish to light-green glauconite grains. Chemical analysis of two glauconite grains from one sample showed a K_2O content of 4.4% and 4.3%. This facies is distributed cyclically, most often alternating with F4.1.

Terebratula biostrome – F4.4

This is one thick bed (>1 m) dominated by loosely to densely packed terebratulids (Fig. 12A). It contains a mixture of well-preserved, articulated specimens (Fig. 12B), sometimes devoid of sediment infill (Fig. 12C), and disarticulated valves (Fig. 12E and F). Many of the latter are fragmented, abraded, heavily bioeroded and encrusted by bryozoans, anomiid bivalves (Fig. 12D), serpulids and craniid brachiopods. The biofabric is variable and complex, with examples of *in situ Terebratula* clumps, pod concentrations and gutter casts (Fig. 12G). Outcrops of this single interval are recognizable for 850 m parallel to the strike, whilst at Cañada Brusca, a low abundance of additional brachiopod species (Table 4) was observed.

Interpretation of Facies Association 4

This facies association crops out in the more distal positions of the depositional profile, where the fine-grained sediment composition indicates low-energy background conditions. This is supported by the occurrence of *C. crista*tum, characteristic of F4.1, which is an extinct pectinid with delicate valves, frequently reported from offshore environments (Aguirre et al., 1996; Robba, 1996; Yesares-García & Aguirre, 2004; Ceregato et al., 2007). Extant species of the homeomorphic genus Amusium (Waller, 2011) inhabit quiet waters on fine sandy and muddy substrates of the Indo-Pacific region, at depths of 10 to 100 m (Fréneix et al., 1987; Minchin, 2003). The benthic foraminiferal assemblage (Fig. 9) is also typical of offshore environments (Rasmussen, 2005). The massive



Shell bed cycles and delta-scale clinoforms 1511

Fig. 10. Sedimentological and palaeontological features of FA4. (A) Stratigraphic log of the base of the Cabezo Alto section (clinothems 1 and 2). (B) Juvenile valve of *Costellamussiopecten cristatum*. (C) Example of cobble-sized angular, metamorphic floating clast. (D) Rounded and bioeroded dolostone clast. (E) Floating clast paraconglomerate at the base of clinothem 1 (examples with arrowheads). The dashed line highlights the base of the paraconglomerate. (F) Detail of the bioclasts in the paraconglomerate of clinothem 1 (*Flabellipecten bosniaskii* and *Cubitostrea frondosa*). (G) R-sediment model, adapted from Kidwell (1985) and Tomašových *et al.* (2006). It explains the fabric pattern with an upward decrease in density of floating clasts by a concomitant increase in burial rates.

fabric can be explained by intense bioturbation and deposition by suspension fall-out (García-García *et al.*, 2006; Longhitano, 2008). The barren to dispersed packing of F4.1 suggests high sedimentary dilution and/or low shell productivity (Tomašových *et al.*, 2006). The good taphonomic preservation of the autochthonous (and some allochthonous in F4.2) macrofossils (Table 4) fits the outer-shelf taphofacies model of Yesares-García & Aguirre (2004). The ichnofabrics also point to low-moderate background sedimentation rates probably affected episodically by high sedimentation rates, as in distal F3.2. Stable background conditions are

© 2018 The Authors. *Sedimentology* published by John Wiley & Sons Ltd on behalf of International Association of Sedimentologists, *Sedimentology*, **66**, 1486–1530




Fig. 11. Examples of facies F4.3 (*Terebratula* pavements; bounded by red dashed lines). (A) *Terebratula* pavement between clinothems 3 and 4 in the Cabezo Alto area. (B) Detail of the pavement shown in (A). Most specimens are articulated and distributed in small clusters of two to three specimens (possibly representing a disrupted biological clumping or patchiness). (C) 'Twin pavements' between clinothems 5 and 6. (D) and (E) Densely packed concentrations in the pavement between clinothems 9 and 10 in the Cañada Brusca sector. Hammer for scale is 33 cm long. (F) Possible *Terebratula* cluster. (G) Loosely packed pavement in more distal positions. The red circle pinpoints a juvenile specimen.

suggested by the dominance of lined burrows: such lining helps to stabilize burrows (constructed as permanent domiciles) in soft substrates (Bromley, 1996; Buatois & Mángano, 2011). The dominance of *Domichnia* therefore indicates well-oxygenated substrates and stable background conditions (Buatois & Mángano, 2011). The local occurrence of *Trichichnus* isp. at the CA section (clinothem 2) might be related to longer periods of stable conditions and a low food content at the sediment–water interface (Pervesler *et al.*, 2008). An event-bed suite can be interpreted based on the occurrence of some *Taenidium* and backfilled, unidentified meniscate traces (possibly *Scolicia* isp.), indicating the activity of deposit feeders. They probably reacted opportunistically to sporadic high-density gravity flows or siltation events associated with storms or other disturbances (de Gibert & Goldring, 2007).

The occurrence of outsized floating clasts (Fig. 10) across the depositional profile is interpreted as the product of storm-induced high-density gravity flows (Postma *et al.*, 1988;




Fig. 12. Main features of FA3 and F4.4 at the Cañada Blanca section. (A) Detailed stratigraphic log for clinothems 9 to 14. (B) Clump of *in situ Terebratula* specimens. Note the articulated specimens, umbo-down orientation, presence of juveniles. (C) Void *Terebratula* displaying the brachidium (geopetal structure). Hammer tip for scale is 2 cm long. (D) Pod concentration filled with coarse siliciclastic grains, *Ditrupa* tubes and two articulated *Terebratula* specimens. Note the sharp-walled, unlined large burrow and numerous anomiid bivalves (*Monia squamma*) encrusting *Terebratula*. (E) Detail of imbricated, strongly altered *Terebratula* valves. Note the abraded foramen and right hinge-tooth in a fragmented ventral valve. Pen tip is 19 mm long. (F) Detail of gutter cast filled with disarticulated *Terebratula* shells. Concave-up, disarticulated ventral valves predominate. (G) View of the basal bed, overlain by gutter casts and the erosive surface separating clinothems 11 and 12. BSFR, basal surface of forced regression. Hammer is 33 cm long.

Mulder & Alexander, 2001; Talling et al., 2012). This is consistent with source areas dominated by schists and phyllites, such as in the Águilas Basin. In particular, according to García-García (2004), the sensitivity of these lithologies to erosion favours the production of high volumes of fine fraction, which in turn enhances the formation of cohesive debris flows. The angularity of these clasts (some of which have weak lithologies) (Fig. 10C) suggests that they bypassed the depositional profile directly from the river or ephemeral stream mouth to reach the distal positions where FA4 was deposited, probably by hyperpycnal flows that transformed into cohesive debris flows. The roundness and the presence of Gastrochaenolites traces on the dolostone clasts suggest that the latter were stored in a delta plain, a beach or a cliff-toe (Uchman et al., 2002; García-García et al., 2011) and were incorporated into the flows during flash floods. The storage area would have been no further away than a few kilometres (Fig. 13), judging from the distribution and structure of the Palomas Unit (Álvarez & Aldaya, 1985). A possible alternative explanation for their occurrence is kelp or seaweed rafting as a main transportation means (Bennett et al., 1994; Garden et al., 2011; Frey & Dashtgard, 2012) but cooccurrence of the floating clasts with other allochthonous elements [out of habitat molluscs (Table 4), plant debris, *Teredolites* isp. and Calpensia bryoliths (Fig. S2)] supports the first hypothesis (MacEachern et al., 2005; Ghinassi, 2007; Moissette et al., 2010; Nalin et al., 2010; Buatois *et al.*, 2011).

In facies F4.3, the frequent pristine preservation of terebratulids, the occurrence of juveniles and disrupted patchiness (Fig. 11A and B), together with the absence of diagnostic features for hydraulic reworking (e.g. Roetzel & Pervesler, 2004), suggest that these pavements probably represent obrution deposits of autochthonous palaeocommunities (Brett & Seilacher, 1991: Fürsich, 1995; Brett et al., 2003). They can be interpreted as mixed assemblages, in part within-habitat time-averaged, and in part census death assemblages (Kidwell, 1998). The occurrence of glauconite in the terebratulid pavements points to conditions of very low terrigenous input (Odin & Fullagar, 1988; Harding et al., 2014). Preservation of glauconite grains (often as well-preserved casts of foraminifera) points to their autochthonous or parautochthonous origin (Amorosi, 1997, 2012). Therefore, compared with F4.1, the Terebratula pavements (F4.3) indicate conditions of notably reduced sedimentation rates. The taphonomic traits and biofabric of these pavements suggest that the *Terebratula* palaeocommunities in the study area were extirpated by siltation events (Emig, 1989; Tomašových & Kidwell, 2017) because fine terrigenous particles clog the lophophore and smother these animals (He *et al.*, 2007). These siltation events probably represent the onset of the next cycle of F4.1 sedimentation. The interpretation here is, therefore, that the pattern of alternating F4.3 and F4.1 facies represents cyclical changes of decreased and increased sedimentation rates.

The 'Terebratula biostrome' (F4.4) shares the dominance of terebratulids with F4.3 (Fig. 12). The variable taphofacies (Table 4) suggests complex taphonomic pathways of mixed biogenicsedimentological origin (Kidwell et al., 1986). The occurrence of *in situ* clumps (Fig. 12B) indicates that the terebratulids were autochthonous to the biotope where FA4 was being deposited. The dominance of Terebratula points to high shell productivity [high hard-part input rates sensu Tomašových et al. (2006)]. In conpod concentrations, pristine void trast.

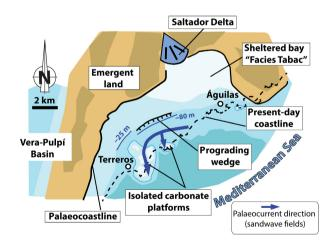


Fig. 13. Proposed palaeogeographic map of the Águilas Basin during deposition of synthem SP1 (Zanclean, MPl3 biozone). The exact position of the palaeocoastline in the western sector is tentative due to the paucity of shallow-water outcrops, and uncertainty as to their attribution to SP1. The indented black line indicates the rollover of the infralittoral prograding wedge and is shown with estimation of approximate inferred palaeobathymetry at the time of deposition of the oldest clinothems. The palaeocurrent direction is inferred from outcrops of stacked sandwave fields at the Terreros and La Carolina sectors (see Fig. 3), migrating seaward.

specimens (geopetal structures) and gutter casts infilled with highly altered and densely packed terebratulid shells, are all characteristic of episodes of rapid burial and hydraulic reworking *in situ* (Fig. 12C to F) (Baeza-Carratalá *et al.*, 2014). Hydraulic disturbances are also demonstrated by the occurrence of a few disarticulated valves of *Spondylus*, a typical element of FA2 (where it is often articulated), which suggests an allochthonous origin.

The abundant fragmented, abraded, bioeroded and encrusted shells (assemblage-level alteration) are typical for prolonged exposure at the sediment-water interface, which, together with the loose to dense packing (shelliness), points to reduced sedimentation rates (Kidwell, 1985, 1989). The rich ichnoassemblage of bioerosion traces (Table 4) is strongly uneven, dominated by Entobia isp. (clionaid sponges), highlighting strong hydrodynamics and background sedimentation rates between <1 g m⁻² and ca 7 g m⁻² (Carballo et al., 1994). The rare occurrence of echinoid rasping traces Gnathichnus pentax coupled with the absence of Radulichnus (scratch marks by herbivorous gastropods and polyplacophorans) (de Gibert et al., 2007) point to dim light or aphotic conditions (Bromley, 2005). The co-occurrence of the above taphonomically altered brachiopod bioclasts, together with abundant pristine specimens, demonstrates that the *Terebratula* palaeocommunity was able to recover from multiple episodic disturbances, where background conditions of strong hydrodynamics and low sedimentation rates were environmentally optimal for these brachiopods (Emig & García-Carrascosa, 1991; Reolid et al., 2012). The co-occurrence of lined and sharpwalled, unlined burrows (Fig. 12D) suggests that the substrate within F4.4 evolved from a softground to a stiffground, indicating a decrease in sedimentation rates (Taylor et al.. 2003: MacEachern et al., 2012b).

Facies 5

Cemented burrowed hybrid packstone (*Glossifungites ichnofacies*)

This facies cannot be attributed to any particular facies association because in some places it adjoins FA4 but elsewhere adjoins FA3. It is treated here as a separate type. The matrix consists of a fine-grained hybrid packstone that is cemented (ca 40% CaCO₃) and completely bioturbated (Fig. 8C). In general, traces are poorly defined but some are attributable to non-

compacted *Thalassinoides* burrows, except for one locality, where many well-defined, non-compacted *Thalassinoides suevicus* occur (Fig. 8D). The material infilling the burrows is similar to the surrounding matrix. In some localities, this facies displays loosely to densely packed skeletal concentrations, but *Ditrupa* is absent.

Interpretation of Facies 5

This facies, interspersed between either FA4 or FA3, is interpreted as the formation of stiffgrounds during phases of low sedimentation rates, which favoured cementation of the sea floor (Taylor *et al.*, 2003; MacEachern *et al.*, 2012b).

GEOMETRIC AND STRATIGRAPHIC STACKING PATTERNS

Geometry

The Cabezo-Alto and Cañada Brusca W sectors enable delta-scale clinoforms *sensu* Patruno *et al.* (2015) to be identified (Figs 1C, 14A and 14B). For example, the clinoform separating clinothems 5 and 6 extends for about 250 m from the toeset-point to the upper rollover (Fig. 1C). The clinoforms display a sigmoidal profile (*sensu* Adams & Schlager, 2000) where, in general, FA2 and facies 3.1 occur in the upper rollover, FA3 in the foreset and FA4 from the lower rollover basinward, in the bottomset. FA1 is best observed in the Cañada Brusca W sector where it occurs in the topset (Fig. 14D to F).

Stacking patterns

The mapping of stratigraphic surfaces on photomosaics, the outcrop study of bed surfaces and the facies distribution show that SP1 displays a south-east prograding and offlapping stacking pattern of sigmoidal clinothems. Twenty-two clinothems were identified in SP1 (numbering in Figs 4 and 14). In the Cabezo Alto (CA) sector, clinothems 1 to 6 display a forestepping pattern (progradation plus aggradation), evolving vertically from FA4 at the base to FA2 at the top; the latter is truncated and overlain by Quaternary deposits (Fig. 14A and B). The aggrading pattern is present in clinothems 5 and 6, which display facies 3.1 at the top of the sections; this contrasts with the adjacent clinothem 4, with facies 2.3 at the top (Fig. 14A and B). The contacts between these clinothems in distal positions consist of facies F4.2 (only at the base of the CA section),

© 2018 The Authors. *Sedimentology* published by John Wiley & Sons Ltd on behalf of International Association of Sedimentologists, *Sedimentology*, **66**, 1486–1530

F4.3 (red lines in Fig. 14A and B), or F5. Starting with clinothem 7, a downstepping pattern is visible, with strong shifts from facies F2.2 and F2.3 to F3.2 (Fig. 14A and B). The contact between these latter clinothems is erosive in the upper part of the sections (Fig. 14C). The offlapping trend is modulated by clinothem 11, which displays the more distal facies F3.1 at the Cañada Brusca W sector compared with adjacent older clinothems (Fig. 14D and E). Clinothem 11 is followed by strong shifts with facies F1.1 and F1.2 in clinothems 12 and 14, alternating with facies F2.3 in clinothems 13 and 15 through prominent erosive surfaces (Figs 5 and 14D to F). Clinothems 11 and 14 are very distinctive and make up marker beds recognized in the Cañada Brusca E, Cañada Brusca W and Cañada Blanca sectors. The Cañada Blanca section is characterized, in general, by alternating facies associations FA1 and FA2 and erosive contacts in between (Fig. 4). This pattern holds except at the base of the section which displays facies associations FA3 and FA4 up to clinothem 11, sharply overlain by facies association FA1 through an erosive surface (Figs 4 and 12).

MAGNETIC SUSCEPTIBILIY AND CARBONATE CONTENT

The overall carbonate content ranges from 13 to 80% (Fig. 4). Maximum values are attained in the rhodolith dominated facies of FA2; they decrease proximally and distally from this facies. In the CA section no cyclicity in $CaCO_3$ is recognizable, whereas in the CBL section the variation appears to roughly coincide with variation trends in magnetic susceptibility. Both the CA and CBL sections display very low magnetic susceptibility (MS) values, increasing only near the clinothem boundaries identified by sedimentological – palaeontological criteria. The maximum value in the whole studied area is recorded in the paraconglomerate interval at the base of section CA (Fig. 4).

DISCUSSION

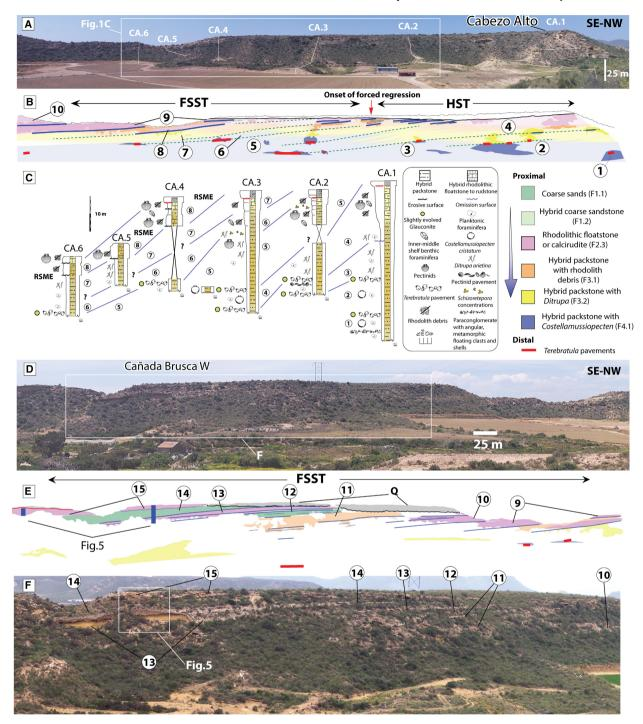
Depositional model

Clinoforms of SP1 have the diagnostic features of sand-prone subaqueous delta-scale clinoforms (Patruno *et al.*, 2015), in particular: (i) steep foresets (\geq 7°, up to 14°) (Fig. 1C); (ii) a sigmoidal profile; (iii) development on a narrow shelf (an

embayment about 14 km wide) (Fig. 13); and (iv) close proximity to the palaeocoast (indicated by bioeroded dolostone clasts of the Palomas Unit). Furthermore, the Pliocene Molino del Saltador delta occurs 6 km north-east from the base of the CA section. This implies that La Serrata and Los Melenchones (Fig. 3B), adjacent to where this delta developed, were already above sea-level during the early Pliocene (Fig. 13).

In general, the facies distribution in SP1 shows a proximal-distal energy gradient with decreasing grain-size distally, especially basinward, beyond the upper rollover (FA3 and FA4). This grain-size distribution matches systems dominated by physical accommodation in which facies belts reflect the hydraulic competence of the sedimentary particles (Pomar & Kendall, 2008). The geometry of the clinoforms is consistent with a prograding distally steepened ramp (Pomar, 2001; Pomar et al., 2002; Martín et al., 2004) or an infralittoral prograding wedge (IPW; Hernández-Molina et al., 2000; Pomar et al., 2015). In both cases, the rollover zone represents an energy threshold above which episodic highenergy conditions affect the topset and below which overall quiet conditions prevail offshore (seaward of the rollover). According to these genetic models, the upper rollover corresponds to the mean storm-weather wave base (SWWB), fostering sediment bypass at the topset and sediment shedding down on the foreset (Hernández-Molina et al., 2000; Pomar et al., 2015), the latter in the form of siltation/suspension fall-out and as sediment gravity-flows (Massari & Chiocci, 2006). Immediately offshore of the upper rollover zone, sedimentation rates peak (upper foreset) and gradually decrease distally, both in frequency and intensity (in the lower foreset and bottomset) (Walsh et al., 2004; Mitchell, 2012). In the original example of an IPW from off Cabo de Gata (southern Spain) described by Hernández-Molina et al. (2000), the rollover lies at about 25 m water depth coincident with the mean SWWB. This bathymetry is compatible with the coralline algal assemblages in the study area (outer topset) (Fig. 7), although, during the early Pliocene, the storm intensities at this latitude were presumably stronger due to warmer sea-surface temperatures (SST) (Emanuel, 2005; Beltran et al., 2011). A conservative depth of 25 to 30 m for the upper rollover zone of the Águilas subaqueous delta-scale clinoforms is, therefore, proposed. The location of the SP1 IPW in the south-western corner of the basin (Fig. 13) implies that it was probably the area most

© 2018 The Authors. *Sedimentology* published by John Wiley & Sons Ltd on behalf of International Association of Sedimentologists, *Sedimentology*, **66**, 1486–1530



Shell bed cycles and delta-scale clinoforms 1517

Fig. 14. Photomosaic of the early Pliocene infralittoral prograding wedge in the western sector of the Águilas Basin, synthem SP1. (A) Cabezo Alto (CA) sector (photograph parallel to depositional strike). White lines indicate the stratigraphic logs in (C). (B) Clinothems and facies indicated with colour code. Blue lines indicate beds identified in the field, red straight lines are *Terebratula* pavements, and dashed lines are the interpreted connection between beds in the topsets–foresets and terebratulid pavements at the toeset–bottomsets. Clinothems identified in the CA sector are indicated by encircled numbers. The topsets of clinothems 4 to 7 are truncated, and overlain by Quaternary conglomerates. (C) Synthetic stratigraphic logs (not composite; indicating dominant biofacies, stratigraphic contacts and correlation between adjacent sections). (D) The Cañada Brusca (CBr) sector viewed obliquely to depositional strike. Inset indicates the position of sector for details in (F). (E) Numbered clinothems and facies contacts as in (D). Colour code for facies as in (B) and (C). (F) Detail of the CBr sector from a view subparallel to depositional strike, with indication of clinothems 10 to 15.

© 2018 The Authors. *Sedimentology* published by John Wiley & Sons Ltd on behalf of International Association of Sedimentologists, *Sedimentology*, **66**, 1486–1530

exposed to easterly storms, as opposed to the laminated silty marls occurring in the north-eastern part of the basin, interpreted as a sheltered bay (Montenat *et al.*, 1978).

Sequence stratigraphy

Two hierarchical sequence ranks were here interpreted for the early Pliocene (late Zanclean, MPl3 biozone) SP1 synthem of the Águilas Basin. The low rank sequences (LRS) are the basic building blocks of the high rank sequence (HRS). In particular, the systems tracts of the HRS are defined both by the LRS stacking patterns and their bounding surfaces (Zecchin & Catuneanu, 2013). The LRS are represented by the identified outcropping clinothems (1 to 22); older ones were eroded, younger ones truncated or covered by colluviums.

Architecture of the high rank sequence

The interpreted HRS is bounded at the top by an extensive unconformity described by Dabrio *et al.* (1991). The basal unconformity is inferred at the Cabezo Alto sector based on changes in facies, strike, dip and micropalaeontological assemblages between the top of SP0 and base of SP1. This basal unconformity, however, crops out at the Terreros section (3.35 km to the southwest) (Fig. S1). Further work is necessary to confirm its presence throughout the study area.

The transgressive systems tract (TST) is interpreted here to crop out at the base of the CA section (only the youngest LRS) (Figs 4 and 10). Since the contact between synthems SP0 and SP1 in the Cabezo Alto does not crop out, the high rank transgressive ravinement surface has not been observed. The highstand systems tract (HST) is interpreted from the forestepping stacked clinothems 1 to 6 (Fig. 14A and B). These clinothems overlie the paraconglomerate at the base of the CA section (facies 4.2, clinothem 1) (Fig. 10), which is interpreted here as the maximum flooding zone (MFZ) (see below). Evidence for the falling stage systems tract (FSST) is shown by the generally downstepping facies stack of clinothems 7 to 22 (Fig. 14). The high rank lowstand systems tract (LST) has not been identified and is thought to occur in a deeper part in the basin, below the present-day sealevel. The general offlapping stacking pattern of the LRS in synthem SP1 (Fig. 14) indicates an overall regressive trend, typical for subaqueous deltas, which form during relative stillstands (highstands or lowstands) (Hernández-Molina

et al., 2000; Pepe *et al.*, 2014; Patruno *et al.*, 2015), or during falling stages of relative sealevel (RSL) (Hansen, 1999; Massari *et al.*, 1999).

High rank transgressive systems tract and maximum flooding zone

The high rank MFZ is interpreted to correspond to the paraconglomerate interval at the base of the CA section (facies 4.2) (Fig. 10), implying that most of the high rank TST does not crop out. According to Zecchin & Catuneanu (2013), the maximum flooding surface (MFS) may correspond to: "a 'cryptic' conceptual horizon within condensed deposits during the time of maximum transgression, without a clear physical expression". Condensation is interpreted here from the pattern of the dispersing upward packing of lithoclasts and bioclasts (Fig. 10), which can be explained by the R-sediment model of Kidwell (1985) (Fig. 10F). This model argues that clasts are increasingly dispersed upward concomitant with an increase in burial rates or higher sedimentary dilution (Dattilo et al., 2012) at the onset of the HST, when sedimentation rates outpace accommodation space. This interpretation assumes a relatively constant frequency of the high-density gravity flow events that deliver allochthonous clasts to these depths (bottomset). In the rest of the synthem, floating lithoclasts in FA3-FA4 are rare and isolated, as expected from higher burial rates during the high rank HST and FSST (Neal & Abreu, 2009). Furthermore, the paraconglomerate interval is densely bioturbated (Zecchin & Catuneanu, 2013) and yields the deepest assemblage of benthic (Fig. 9) and planktonic foraminifera (Leckie & Olson, 2003). This includes frequent or common outer shelf taxa, such as Planulina ariminensis and Uvigerina peregrina. The high species richness of macrofossils also implies a longer window of time-averaging. Moreover, the position of this interval at the base of the prograding low rank clinothems reinforces its interpretation as the MFZ. Thus the paraconglomerate interval of clinothem 1 is here interpreted as a high rank backlap shell/clast bed. The paraconglomerate interval also coincides with the strongest magnetic susceptibility in the whole study area (Fig. 4).

High rank highstand and falling stage systems tracts

The forestepping stacking pattern (progradation plus aggradation) of clinothems 1 to 6, coupled with gradual facies changes, indicates a normal regression and are attributed to the high rank HST (Catuneanu & Zecchin, 2016). In contrast, clinothems 7 to 22 display a general downstepping stacking pattern with strong shallowingupward facies shifts and sharp erosional contacts. These traits are diagnostic for forced regression, and hence are interpreted as the FSST (Massari et al.. 2002: Massari & D'Alessandro, 2012). Forced regression is likewise indicated by frequent 'internal unconformity surfaces' (IUS) such as those reported by Massari & D'Alessandro (2012). The IUS in the study area are interpreted here to essentially represent low rank regressive surfaces of marine erosion (RSME) (Plint, 1988; Plint & Nummedal, 2000) (Figs 4 and 5). The contact between clinothems 13 and 14 in the outer topset and rollover zone is a good example of a surface interpretable as a RSME (Figs 5I and 14D to F). This surface records a strong facies shift from F2.3 (lower shoreface) to F1.2 (middle to upper shoreface), the latter prograding to F1.1 (upper shoreface to foreshore). The material of F1.2 passively filled truncated Thalassinoides burrows (Glossifungites ichnofacies) in clinohem 13 (Fig. 5J) (MacEachern et al., 1992, 2012b). A subsequent low rank RSL rise partially eroded the upper shoreface-foreshore facies of clinothem 14 (F1.1) forming a low rank onlap shell bed (F2.4) (e.g. Zecchin, 2007). The lithofacies and biofacies F2.3 of clinothem 15 (Fig. 5) suggest an amplitude of about 15 to 20 m of sealevel rise with respect to clinothem 14.

The erosive surfaces at the CBL section (Figs 4, 6 and 15) are interpreted here to have formed by scouring associated with high-frequency variations of base level (Massari & D'Alessandro, 2012). However, the 'master RSME' or high rank RSME, which represents the onset of forced regression in the high rank sequence, is not the most prominent interpreted RSME in the study area. This can be explained by gradually stronger shoreface erosion at increasingly lower sea-levels (when the amplitude of the RSL fall of the low rank cycles is enhanced by the falling sea-level trend of the high rank cycle). In the Cabezo Alto sector, the erosive surfaces disappear distally and these distal portions are interpreted here as basal surfaces of forced regression.

Architecture of proximal low rank sequences

In the context of hierarchical sequence stratigraphy, Schlager (2004, 2010) recognized 'Ssequences and P-sequences'. The P-sequences have only TST and HST, while S-sequences also contain FSST and LST: P-sequences are equivalent to the small-scale cycles (metres to decametres in thickness) of Zecchin (2007), where R, T-R or T cycle types were recognized based on the predominant development of transgressive (T) or regressive (R) deposits. In general, the clinothems of SP1 can be interpreted as R and T-R cycles, with variations in the architecture depending on the position in the depositional profile and the systems tracts of the HRS. In the Cañada Blanca sector, the most common motif of LRS associated with the high rank FSST consists of R cycles bounded by erosive surfaces overlain by thick skeletal concentrations and a coarsening upward trend (Figs 4, 6 and 15). Some skeletal concentrations can be attributed to shelly tempestites because the texture and grainsize of the matrix is similar to or coarser than that of the material underlying the erosive surface (Figs 5A, 15A and 15B). Distinguishing low rank onlap shell beds (OSB) in shoreface environments from bedsets, which display tempestite amalgamation unrelated to shoreline shifts, is difficult (Zecchin et al., 2017). This is because high-frequency, low-amplitude RSL fluctuations result in subtle facies variations in shoreface environments (Zecchin, 2007). Onlap shell beds form under low sedimentation rates when transgression creates accommodation space further onshore. Skeletal material then accumulates in the shoreface, producing loose to dense packing due to low sedimentary dilution (Fig. 15F). The resulting biofabric of the OSB thus reflects a complex history of multiple events of biotic (bulldozing organisms) and/or hydraulic reworking, along with differential winnowing by storms and tidal currents (Kidwell, 1991; Zecchin et al., 2017). In the Cañada Blanca sector, erosive surfaces carved on coarse-grained F1.2 (Fig. 15C and D) and mantled by thick, shell-rich facies with fine-grained matrix (F2.4) (Fig. 15E) are interpreted to reflect RSL fluctuations (Massari et al., 2002; Cattaneo & Steel, 2003). The abundance of complete rhodoliths in many of these shell beds (F2.4) (Fig. 6C) indicates low sedimentation rates (Aguirre et al., 2017).

Architecture of distal low rank sequences

The interpretation here is that the internal architecture of the clinothems in FA4 consists of low rank TST formed by *Terebratula* pavements (F4.3) and the overlying hybrid packstone, with dispersed to barren packing (F4.1), represents the low rank HST. These cycles therefore conform to the structure of R cycles. In more proximal positions, the *Terebratula* pavements are

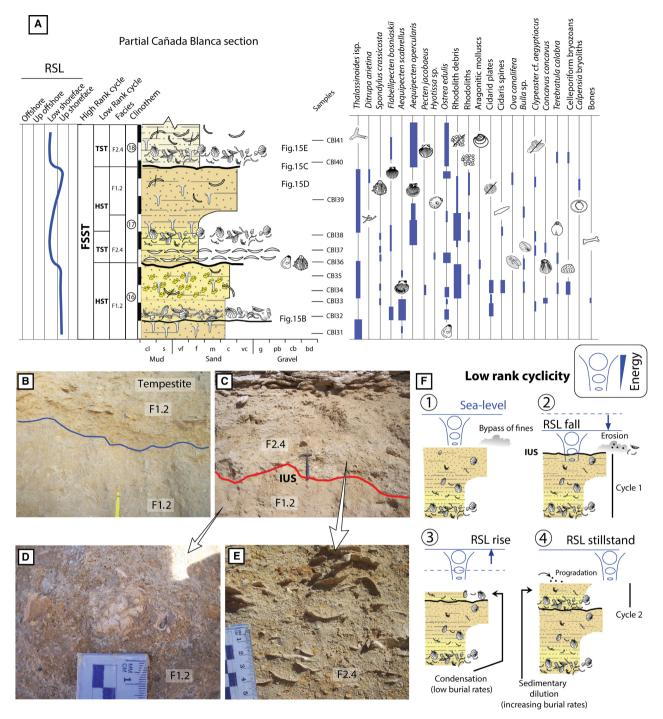


Fig. 15. Examples of low rank cycles in the Cañada Blanca section with alternating F1.2 and F2.4. (A) Detailed log for clinothem 17. (B) Example of tempestite in the upper part of clinothem 16. Yellow stick part for scale is 10 cm long. (C) Transition from clinothems 17 and 18 through an erosive surface (red line) interpreted as an 'internal unconformity surface' (IUS). Hammer is 33 cm long. (D) Rhodolith and *Clypeaster* fragment in coarse siliciclastic grains of F1.2, below the IUS. (E) Fine-grained hybrid matrix with loosely packed pectinid shells (F2.4). (F) Interpretation of the high-frequency cycle motifs at the Cañada Blanca section, bound by erosive surfaces overlain by shell-rich deposits and coarsening upward lithology.

occasionally replaced by the *Glossifungites* ichnofacies (F5) or shell beds (F3.4). A genetic model of these R cycles is presented below.

During stillstand stages of the low rank RSL, sediment aggraded in the topset until reaching the base level. Accommodation space thus

© 2018 The Authors. *Sedimentology* published by John Wiley & Sons Ltd on behalf of International Association of Sedimentologists, *Sedimentology*, **66**, 1486–1530

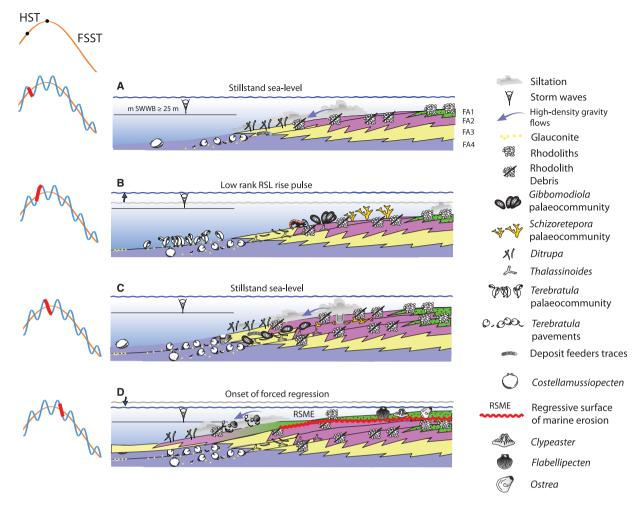


Fig. 16. Simplified depositional model for the infralittoral prograding wedge in the Águilas Basin. (A) Stillstand stage with no accommodation space at the topset. Storms sweep sediment downslope and clinothems prograde. (B) Low rank relative sea-level (RSL) rise creates accommodation space, sediments are trapped in nearshore environments. The sediment-starved distal areas are suitable for suspension feeder palaeocommunities. (C) Reduced rate of RSL rise is outpaced by sedimentation rate, filling up available space in the topset and resuming progradation in the foresets. Suspension feeder communities are extirpated or retreat offshore. *Ditrupa* and deposit feeders thrive. (D) The RSL fall produced forced regression. Base level intersects the sea floor, eroding the topset and leading to resedimentation and mixing up downslope.

became unavailable at the topset and progradation in the foreset resumed, eventually forming a new clinothem (Rich, 1951; Swift & Thorne, 1991; Pomar & Kendall, 2008; Pomar *et al.*, 2015) (Fig. 16A). Background conditions with frequent siltation events and high-density gravity flows in the foreset (F3.2) are indicated by opportunistic faunal responses, including the dominance of *Ditrupa*, infaunal benthic foraminifera and ichnoassemblages of vagile deposit feeders. During these stillstand stages, F4.1 was deposited at the lower rollover and bottomset.

During stages of low rank RSL rise (Fig. 16B), progradation in the foreset switched off and

clinoforms developed as omission surfaces in the bottomsets and foresets, and often as transgressive lags or low rank OSB in the upper foresets and topsets (Massari *et al.*, 1999) (Fig. 5). This is because the base level rose concomitantly with the RSL, creating accommodation space in proximal settings of the topset. This was accompanied by reduced fluvial gradients and sediment trapping in nearshore environments, while more distal settings (mainly, foreset and bottomset) were left starved (Brett, 1998; Embry, 2009; Dattilo *et al.*, 2012). Compared with other examples of subaqueous delta-scale clinoforms (Pomar *et al.*, 2002), low rank RSL rise stages in the study area

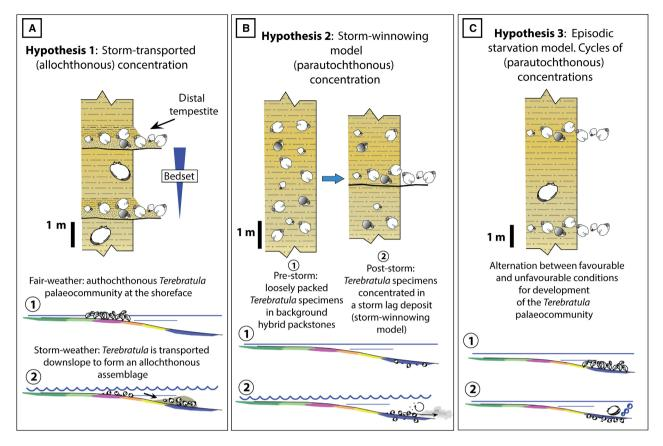


Fig. 17. Models to explain the *Terebratula* pavements in the study area. (A) The allochthonous concentration model. (B) The storm-winnowing model. (C) The episodic-starvation model.

did not result in aggrading clinothems. Rather, they were non-accretionary, forming only hiatal skeletal concentrations. This implies lower sedimentation rates of the Aguilas subaqueous deltascale clinoforms compared to those at Migjorn (Pomar et al., 2002). The conditions of low-sedimentation rate fostered: (i) the colonization of the bottomsets-toesets and foresets by palaeocommunities of siltation-sensitive suspension feeders (Brett, 1998), in this case from proximal to distal: Schizoretepora, Gibbomodiola and Terebratula (Fig. 1C); (ii) the formation of authigenic minerals such as glauconite (Kidwell, 1991; Catuneanu, 2006; Amorosi, 2012); (iii) the development of densely packed shell beds in the middle-upper parts of the foresets (Fig. 8B) due to sediment starvation and differential winnowing (R-sediment model of Kidwell, 1985); and (iv) the formation of firmgrounds associated with cementation, enabling colonization by callianassid shrimps and development of the Glossifungites ichnofacies (Taylor et al., 2003: MacEachern et al., 2012b) (Fig. 8C and D).

Hypotheses about the formation of the *Terebratula* pavements

Three main hypotheses are considered here to explain the genesis of the *Terebratula* pavements (Fig. 17):

1 The allochthonous concentration hypothesis (Kidwell et al., 1986) envisages that the terebratulids were deposited at the lower rollover and bottomsets after being entrained in high-density gravity flows induced by storms or other disturbances (for example, internal waves). Their autochthonous habitat would be located in more proximal environments (for example, the upper rollover and outer topset) (Fig. 17A). This hypothesis is rejected because of: (i) the lack of diagnostic physical sedimentary structures for shelly tempestites (Einsele & Seilacher, 1991; Einsele, 2000; Flügel, 2004; Roetzel & Pervesler, 2004; Myrow, 2005); and (ii) the absence in nearly all pavements of other taxa that are abundant or dominant in more proximal environments of the depositional profile. An allochthonous concentration would consist of a mixture of taxa entrained and mixed up from different habitats (Leighton & Schneider, 2004). Furthermore, to produce an allochthonous brachiopod-dominated concentration at the bottomsets, there should be high brachiopod productivity in the presumably autochthonous habitat in more proximal environments, which was not observed in the study area.

2 The storm-winnowing model (Dattilo et al., 2008, 2012) considers that the *Terebratula* pavements are concentrated autochthonous shell lags that result from differential winnowing of the fine-grained sediment during storms (Fig. 17B). This hypothesis is rejected because, to produce such a dominance and abundance of terebratulids, high brachiopod productivity should occur throughout the stratigraphic intervals of FA4, between terebratulid pavements. These, instead, are barren or are characterized by dispersed *Costellamussiopecten*.

3 The *episodic starvation model* (Dattilo *et al.*, 2008, 2012) considers that the *Terebratula* concentrations are the result of biological processes during stages of low sedimentation rates (Fig. 17C). This hypothesis is supported by the disrupted biological patchiness, the presence of juveniles, the dominance of articulated, pristine shells and by the occurrence of glaucony, a typical proxy for condensed deposits. The occurrence of *Terebratula* clumps (*sensu* Kidwell *et al.*, 1986) in F4.4 demonstrates that *Terebratula* is autochthonous to FA4 (Hallam, 1961; Middlemiss, 1962; Fürsich, 1995).

Magnetic susceptibility and carbonate content

Quartz, calcite and organic compounds yield very weak to negative magnetic susceptibility (MS) values (diamagnetic minerals). In contrast, paramagnetic minerals such as clays (smectite, illite and chlorite); ferromagnesian minerals (biotite, tourmaline, pyroxenes and amphiboles); iron sulphides (pyrite and marcasite) and iron carbonates (siderite and ankerite), yield MS values several orders of magnitude higher than those of diamagnetic minerals, which dominate the signal when present in bulk samples (Davies et al., 2013; Sullivan & Brett, 2013). Magnetic susceptibility in marine sedimentary rocks is usually considered as a proxy for the proportion of iron-rich sediments derived from terrestrial sources (Ellwood et al., 2000; Sullivan & Brett, 2013). High MS values are considered to be attained during regressive stages, when

increased erosion delivers proportionally higher amounts of terrestrial iron-rich sediments into the marine basin (Sullivan & Brett, 2013). This argument has been contradicted by the report of distinct MS peaks associated with surfaces of maximum starvation (Ellwood et al., 2011). This can be explained by concentration of paramagnetic particles derived from aeolian sources (Reuter et al., 2013). Likewise, very low to negative MS values, as in the Águilas Basin, SP1, may be explained by a very low terrigenous input and/or dilution of terrigenous particles in biogenic carbonate (Reuter et al., 2013). When distinct positive MS peaks are the result of increased terrigenous input, MS trends anticorrelate with those of $CaCO_3$ (Davies *et al.*, 2013; Rothwell & Croudace, 2015). At the CA section, distinct MS peaks are coincident with a relative increase in $CaCO_3$ content (Fig. 4), suggesting that the MS values in such cases are associated with condensation. These peaks occur at the clinothem boundaries that were interpreted as omission surfaces (Glossifungites ichnofacies) or condensed intervals (paraconglomerate and Terebratula pavements) based on sedimentological and palaeontological features. The weak MS values are also potentially influenced by the slightly evolved glauconite content, which is paramagnetic (Amorosi, 1997).

Progradation rates of the lower rank cycles

Biostratigraphic data constrain the maximum possible duration of the HRS to somewhat less than 700 kyr. The yellowish to light green colour of the glauconite grains that separate the LRS in facies 4.3 suggests that, in terms of maturity, this is a slightly evolved stage. This was confirmed in one sample, where glauconite grains had a K₂O content of *ca* 4%. According to Amorosi (2012), the slightly evolved glaucony would indicate sediment-starved periods lasting about 10^4 years, implying that the LRS in the study area can be interpreted as high-frequency cycles in the Milankovitch band. The cyclicity in variation of terrigenous input is also recorded in the patterns of magnetic susceptibility and calcium carbonate content (Fig. 4). These patterns of magnetic susceptibility are similar to those reported by Davies et al. (2013) for the high-frequency cycles of the Llucmajor platform (Miocene, Spain), reinforcing the above interpretation. If this is true, the time-span encompassed by the HRS is considerably less than the 700 kyr suggested by biostratigraphic proxies.

CONCLUSIONS

The Águilas Basin records subaqueous deltascale clinoforms that prograded during the early Pliocene (MPl3 biozone) in mixed temperate carbonate-siliciclastic environments. The sedimentological and palaeontological features of these clinoforms are compatible with the infralittoral prograding wedge model. The prograding units formed during the highstand and falling stages of a high rank relative sea-level cycle, and the biostratigraphic data indicate that this progradation lasted for less than 700 kyr. The basic building blocks of this sequence are clinothems whose internal architecture generally consists of skeletal concentrations overlain by a stratigraphic interval with a more disperse packing. In distal positions of the depositional profile, the skeletal concentrations consist of terebratulid brachiopod pavements. These pavements are distributed cyclically; they are interpreted here to have formed during high-frequency relative sea-level rise pulses that led to sediment starvation in these distal environments. During stillstand stages, accommodation space eventually became unavailable in the topset of the clinoforms, leading to a resumption in the progradation of the clinoform system, extirpating the brachiopod communities until the next cycle of relative sea-level rise. In other examples of subaqueous deltas, similar brachiopod assemblages bound the clinobedded unit at the base and the top, but did not occur on the clinoforms, as seen in the Águilas Basin. This implies lower progradation rates of the Águilas Basin clinoforms, allowing enough time for these benthic communities to develop. The occurrence of slightly evolved glauconite in the Águilas Basin suggests that these high-frequency cycles fall within the Milankovitch band, probably precession.

ACKNOWLEDGEMENTS

We thank Gregorio Romero Sánchez from the Paleontological Heritage Service of the Community of Murcia (Spain), for granting permits to conduct palaeontological fieldwork in the study area; Javier Souto-Derungs, Andrey Ostrovsky and Eric Wolfgring for their help with the SEM images and the identification of *Schizoretepora*. We thank Alfred Uchman for cross-checking identifications of certain trace fossils and for palaeoenvironmental suggestions about the Macaronichnus–Ophiomorpha ichnofabric. Thanks to Martin Maslo, Christa Hermann, Robert Peticzka and Theodoros Ntaflos for the analysis of carbonate content and glauconite. This work was inspired during fieldwork in the Águilas Arc with Jesús Soria, Hugo Corbí, Jordi Martinell, Rosa Domènech and Cristino Dabrio, all of whom are also thanked for providing literature and for discussions in the field. We thank Guillermo Díaz-Medina, Johann Hohenegger, Wolfgang Eder, Vlasta Ćosović, Adam Tomašových, Rafał Nawrot and many other colleagues for fruitful discussions and suggestions. Special thanks to Ildefonso Bajo and Enrico Borghi for their input about the taxonomy of Pliocene echinoids; to Julio Aguirre and Juan Carlos Braga for sending literature about rhodoliths and Andrés Guilabert for his help with Digital Terrain Models. We thank Michael Stachowitsch and Alexander Hugh Rice for improving the language. We thank the Editors Peir Pufahl and Christopher R. Fielding for the constructive comments during the review process. The stimulating reviews of Massimo Zecchin, Carlton Brett and an anonymous colleague significantly improved the final version of this manuscript. The authors declare that there is no conflict of interest.

REFERENCES

- Abbott, S.T. (1997) Mid-cycle condensed shellbeds from mid-Pleistocene cyclothems, New Zealand: implications for sequence architecture. *Sedimentology*, **44**, 805–824.
- Abu-Zied, R.H., Rohling, E.J., Jorissen, F.J., Fontanier, C., Casford, J.S. and Cooke, S. (2008) Benthic foraminiferal response to changes in bottom-water oxygenation and organic carbon flux in the eastern Mediterranean during LGM to Recent times. *Mar. Micropaleontol.*, 67, 46–68.
- Adams, E.W. and Schlager, W. (2000) Basic types of submarine slope curvature. J. Sediment. Res., 70, 814– 828.
- Aguirre, J., Braga, J.C., Jiménez, A.P. and Rivas, P. (1996) Substrate-related changes in pectinid fossil assemblages. *Palaeogeogr. Palaeoclimatol. Palaeoecol.*, **126**, 291–308.
- Aguirre, J., de Gibert, J.M. and Puga-Bernabéu, A. (2010) Proximal-distal ichnofabric changes in a siliciclastic shelf, Early Pliocene, Guadalquivir Basin, southwest Spain. *Palaeogeogr. Palaeoclimatol. Palaeoecol.*, **291**, 328-337.
- Aguirre, J., Braga, J.C., Martín, J.M. and Betzler, C. (2012) Palaeoenvironmental and stratigraphic significance of Pliocene rhodolith beds and coralline algal bioconstructions from the Carboneras Basin (SE Spain). *Geodiversitas*, **34**, 115–136.
- Aguirre, J., Braga, J.C. and Bassi, D. (2017) Rhodoliths and Rhodolith beds in the rock record. In: *Rhodolith/Mäerl Beds: A Global Perspective* (Eds R. Riosmena-Rodríguez, W. Nelson and J. Aguirre), pp. 105–138. Springer International Publishing, Basel.

- Álvarez, F. and Aldaya, F. (1985) Las unidades de la Zona Bética en la región de Águilas-Mazarrón (Prov. de Murcia). *Estud. Geol.*, 41, 139–148.
- Amorosi, A. (1997) Detecting compositional, spatial, and temporal attributes of glaucony: a tool for provenance research. Sed. Geol., 109, 135–153.
- Amorosi, A. (2012) The occurrence of glaucony in the stratigraphic record: distribution patterns and sequencestratigraphic significance. In: *Linking Diagenesis to Sequence Stratigraphy* (Eds S. Morad, J.M. Ketzerand and L.F. De Ros), pp. 37–53. John Wiley and Sons, West Sussex.
- Amorosi, A., Sammartino, I. and Tateo, F. (2007) Evolution patterns of glaucony maturity: a mineralogical and geochemical approach. *Deep Sea Res. Part II*, **54**, 1364–1374.
- Anell, I. and Midtkandal, I. (2015) The quantifiable clinothem–types, shapes and geometric relationships in the Plio-Pleistocene Giant Foresets Formation, Taranaki Basin, New Zealand. *Basin Res.*, **29**, 277–297.
- Baeza-Carratalá, J.F., Giannetti, A., Tent-Manclús, J.E. and Joral, F.G. (2014) Evaluating taphonomic bias in a stormdisturbed carbonate platform: effects of compositional and environmental factors in Lower Jurassic brachiopod accumulations (Eastern Subbetic Basin, Spain) Early Jurassic Brachiopod taphofacies. *Palaios*, 29, 55–73.
- Bardají, T., Silva, P., Goy, J.L., Zazo, C., Dabrio, C. and Civis, J. (1999) Recent evolution of the Águilas Arc Basins (SE, Spain): Sea-level record and neotectonics. *M.B.S.S. Newletters*, 21, 21–26.
- Bardají, A.T., Zazo, C., Goy, J.L., Silva, P.G. and Dabrio, C.J. (2001) Registro de los cambios del nivel del mar en la Cuenca de Águilas (Murcia, SE de España). In: V Iberian Quaternary Meeting and I Quaternary Congress of Countries of Iberian Languages (Eds R. Taborda, J. Cascalho and L. Ortlieb), pp. 245–248. Sociedade Geológica de Portugal, Lisbon.
- Beckvar, N. and Kidwell, S.M. (1988) Hiatal shell concentrations, sequence analysis, and sealevel history of a Pleistocene coastal alluvial fan, Punta Chueca, Sonora. *Lethaia*, **21**, 257–270.
- Beltran, C., Flores, J.A., Sicre, M.A., Baudin, F., Renard, M. and De Rafélis, M. (2011) Long chain alkenones in the Early Pliocene Sicilian sediments (Trubi Formation— Punta di Maiata section): Implications for the alkenone paleothermometry. *Palaeogeogr. Palaeoclimatol. Palaeoecol.*, 308, 253–263.
- Ben Moussa, A. (1994) Les bivalves néogènes du Maroc septentrional (façade atlantique et méditerranéenne). Biostratigraphie, Paléobiogéographie et Paléoécologie. Documents du Laboratoire de Géologie de Lyon (Fr), 132, 1–281.
- Bennett, M.R., Doyle, P., Mather, A.E. and Woodfin, J.L. (1994) Testing the climatic significance of dropstones: an example from southeast Spain. *Geol. Mag.*, **131**, 845–848.
- Blomeier, D., Dustira, A.M., Forke, H. and Scheibner, C. (2013) Facies analysis and depositional environments of a storm-dominated, temperate to cold, mixed siliceouscarbonate ramp: the Permian Kapp Starostin Formation in NE Svalbard. Norw. J. Geol./Nor. Geol. Foren., 93, 75–93.
- Braga, J.C. and Martín, J.M. (1996) Geometries of reef advance in response to relative sea-level in a Messinian (uppermost Miocene) fringing reef (Cariatiz reef, Sorbas Basin, SE Spain). Sed. Geol., 107, 61–81.
- **Brett, C.E.** (1998) Sequence stratigraphy, paleoecology, and evolution; biotic clues and responses to sea-level fluctuations. *Palaios*, **13**, 241–262.

- Brett, C.E. and Seilacher, A. (1991) Fossil lagerstätten; a taphonomic consequence of event sedimentation. In: *Cycles and Events in Stratigraphy* (Eds G. Einsele, W. Ricken and A. Seilacher), pp. 283–297. Springer-Verlag, Berlin.
- Brett, C.E., Algeo, T.J. and McLaughlin, P.I. (2003) The use of event beds and sedimentary cycles in high-resolution stratigraphic correlation of lithologically repetitive successions: the Upper Ordovician Kope Formation of Northern Kentucky and Southern Ohio. In: *High-Resolution Stratigraphic Approaches to Paleobiology* (Eds P. Harries and D. Geary), pp. 315–351. Kluwer Academic/ Plenum Press, Boston.
- Bromley, R.G. (1996) Trace Fossils. Biology, Taphonomy and Applications, 2nd edn, p. 361. Chapman and Hall, London.
- Bromley, R.G. (2005) Preliminary study of bioerosion in the deep-water coral *Lophelia*, Pleistocene, Rhodes, Greece. In: *Cold-water Corals and Ecosystems* (Eds A. Freiwaldand and J.M. Roberts), pp. 895–914. Springer, Berlin.
- Bromley, R.G., Milan, J., Uchman, A. and Hansen, K.S. (2009) Rheotactic *Macaronichnus*, and human and cattle trackways in Holocene beachrock, Greece: reconstruction of paleoshoreline orientation. *Ichnos*, **16**, 103–117.
- Buatois, L.A. and Mángano, M.G. (2011) Ichnology. Organism-Substrate Interactions in Space and Time, p. 358. Cambridge University Press, Cambridge.
- Buatois, L.A., Saccavino, L.L. and Zavala, C. (2011) Ichnologic signatures of hyperpycnal flow deposits in Cretaceous river-dominated deltas, Austral Basin, southern Argentina, Sediment transfer from shelf to deep water— Revisiting the delivery system. *AAPG Studies in Geology*, **61**, 153–170.
- Buatois, L.A., Delgado, M. and Mángano, M.G. (2015) Disappeared almost without a trace: Taphonomic pathways and the recognition of hidden bioturbation events in Eocene storm deposits (Paují Formation, Lake Maracaibo, Venezuela). Ann. Soc. Geol. Pol., 85, 473–479.
- Carballo, J.L., Sánchez-Moyano, J.E. and García-Gómez, J.C. (1994) Taxonomic and ecological remarks on boring sponges (Clionidae) from the Straits of Gibraltar (southern Spain): tentative bioindicators? *Zool. J. Linn. Soc.*, **112**, 407–424.
- Cattaneo, A. and Steel, R.J. (2003) Transgressive deposits: a review of their variability. *Earth Sci. Rev.*, **62**, 187–228.
- Catuneanu, O. (2006) Principles of Sequence Stratigraphy, p. 386. Elsevier, Amsterdam.
- Catuneanu, O. and Zecchin, M. (2016) Unique vs. nonunique stratal geometries: relevance to sequence stratigraphy. Mar. Pet. Geol., 78, 184–195.
- Catuneanu, O., Galloway, W.E., Kendall, C.G., St, C., Miall,
 A.D., Posamentier, H.W., Strasser, A. and Tucker, M.E.
 (2011) Sequence stratigraphy: methodology and nomenclature. *Newsl. Stratigr.*, 44, 173–245.
- Ceregato, A., Raffi, S. and Scarponi, D. (2007) The circalittoral/bathyal paleocommunities in the Middle Pliocene of Northern Italy: The case of the Korobkovia oblonga–Jupiteria concava paleocommunity type. Geobios, 40, 555–572.
- Coppier, G., Griveaud, P., de Larouziere, F.D., Montenat, C. and Ott d'Estevou, P. (1989) Example of Neogene tectonic indentation in the Eastern Betic Cordilleras: the Arc of Águilas (Southeastern Spain). *Geodin. Acta*, **3**, 37–51.
- Corbí, H. and Soria, J.M. (2016) Late Miocene–early Pliocene planktonic foraminifer event-stratigraphy of the Bajo Segura basin: A complete record of the western Mediterranean. *Mar. Pet. Geol.*, **77**, 1010–1027.

© 2018 The Authors. *Sedimentology* published by John Wiley & Sons Ltd on behalf of International Association of Sedimentologists, *Sedimentology*, **66**, 1486–1530

- Cuevas-Castell, J.M., Betzler, C., Roessler, J., Hüssner, H. and Peinl, M. (2007) Integrating outcrop data and forward computer modelling to unravel the development of a Messinian carbonate platform in SE Spain (Sorbas Basin). Sedimentology, 54, 423–441.
- Dabrio, C.J., Bardají, T., Zazo, C. and Goy, J.L. (1991) Effects of sea-level changes on a wave-worked Gilbert-type delta (Late Pliocene, Águilas Basin, SE Spain). *Cuad. Geol. Ibérica*, 15, 103–137.
- Dattilo, B.F., Brett, C.E., Tsujita, C.J. and Fairhurst, R. (2008) Sediment supply versus storm winnowing in the development of muddy and shelly interbeds from the Upper Ordovician of the Cincinnati region, USA. *Can. J. Earth Sci.*, **45**, 243–265.
- Dattilo, B.F., Brett, C.E. and Schramm, T.J. (2012) Tempestites in a teapot? Condensation-generated shell beds in the Upper Ordovician, Cincinnati Arch, USA. *Palaeogeogr. Palaeoclimatol. Palaeoecol.*, **367**, 44–62.
- Davaud, E. and Septfontaine, M. (1995) Post-mortem onshore transportation of epiphytic foraminifera: recent example from the Tunisian coastline. J. Sediment. Res., 65, 136–142.
- Davies, E.J., Ratcliffe, K.T., Montgomery, P., Pomar, L., Ellwood, B.B. and Wray, D.S. (2013) Magnetic susceptibility (χ) stratigraphy and chemostratigraphy applied to an isolated carbonate platform reef complex; Llucmajor Platform, Mallorca. In: *Deposits, Architecture,* and Controls of Carbonate Margin, Slope and Basinal Settings (Eds K. Verwer, T.E. Playton and P.M. Harris), SEPM Spec. Publ., **105**, 142–156.
- Di Celma, C., Ragaini, L., Cantalamessa, G. and Landini, W. (2005) Basin physiography and tectonic influence on the sequence architecture and stacking pattern: Pleistocene succession of the Canoa Basin (central Ecuador). *Geol. Soc. Am. Bull.*, **117**, 1226–1241.
- **Drummond, C.N.** and **Wilkinson, B.H.** (1996) Stratal thickness frequencies and the prevalence of orderedness in stratigraphic sequences. *J. Geol.*, **104**, 1–18.
- **Dumas, S.** and **Arnott, R.W.C.** (2006) Origin of hummocky and swaley cross-stratification—The controlling influence of unidirectional current strength and aggradation rate. *Geology*, **34**, 1073–1076.
- Einsele, G. (2000) Sedimentary Basins: Evolution, Facies, and Sediment Budget, p. 792. Springer-Verlag, Berlin.
- Einsele, G. and Seilacher, A. (1991) Distinction of tempestites and Turbidites. In: *Cycles and Events in Stratigraphy* (Eds G. Einsele, W. Rickenand and A. Seilacher), pp. 377–382. Springer-Verlag, Berlin.
- Ellwood, B.B., Crick, R.E., Hassani, A.E., Benoist, S.L. and Young, R.H. (2000) Magnetosusceptibility event and cyclostratigraphy method applied to marine rocks: detrital input versus carbonate productivity. *Geology*, **28**, 1135– 1138.
- Ellwood, B.B., Algeo, T.J., El Hassani, A., Tomkin, J.H. and Rowe, H.D. (2011) Defining the timing and duration of the Kačák Interval within the Eifelian/Givetian boundary GSSP, Mech Irdane, Morocco, using geochemical and magnetic susceptibility patterns. *Palaeogeogr. Palaeoclimatol. Palaeoecol.*, **304**, 74–84.
- Emanuel, K. (2005) Increasing destructiveness of tropical cyclones over the past 30 years. *Nature*, **436**, 686.
- Embry, A.F. (1993) Transgressive–regressive (T–R) sequence analysis of the Jurassic succession of the Sverdrup Basin, Canadian Arctic Archipelago. *Can. J. Earth Sci.*, **30**, 301– 320.

- Embry, A.F. (1995) Sequence boundaries and sequence hierarchies: problems and proposals. In: Sequence Stratigraphy on the Northwest European Margin (Eds R.J. Steel, F.L. Felt, E.P. Johannessen and C. Mathieu), NPF Spec. Publ., 5, 1–11.
- Embry, A.F. (2009) Practical sequence stratigraphy. *Can. Soc. Petrol. Geol.*, 81. Available at www.cspg.org
- Emig, C.C. (1989) Observations préliminaires sur l'envasement de la biocoenose à *Gryphus vitreus* (Brachiopoda), sur la pente continentale du Nord de la Corse (Méditerranée). Origines et conséquences. *C. R. Acad. Sci. Ilb. Mec.*, **309**, 337–342.
- Emig, C.C. and García-Carrascosa, M.A. (1991) Distribution of *Gryphus vitreus* (Born, 1778) (Brachiopoda) on transect P 2 (Continental margin, French Mediterranean coast) investigated by submersible. *Sci. Mar.*, 55, 385–388.
- Fiorini, F. and Vaiani, S.C. (2001) Benthic foraminifers and transgressive-regressive cycles in the Late Quaternary subsurface sediments of the Po Plain near Ravenna (Northern Italy). Bollettino della Societa Paleontologica Italiana, 40, 357–404.
- Flügel, E. (2004) Microfacies Analysis of Carbonate Rocks. Analysis, Interpretation and Application, p. 976. Springer-Verlag, Berlin.
- Franseen, E.K. and Mankiewicz, C. (1991) Depositional sequences and correlation of middle (?) to late Miocene carbonate complexes, Las Negras and Níjar areas, southeastern Spain. Sedimentology, 38, 871–898.
- Frébourg, G., Hasler, C.A. and Davaud, E. (2012) Uplifted marine terraces of the Akamas Peninsula (Cyprus): evidence of climatic conditions during the Late Quaternary highstands. Sedimentology, 59, 1409–1425.
- Frey, S.E. and Dashtgard, S.E. (2012) Seaweed-assisted, benthic gravel transport by tidal currents. Sed. Geol., 265, 121–125.
- Fürsich, F.T. (1995) Shell concentrations. Eclogae Geol. Helv., 88, 643–655.
- Fürsich, F.T., Oschmann, W., Jaitly, A.K. and Singh, I.B. (1991) Faunal response to transgressive-regressive cycles: example from the Jurassic of western India. *Palaeogeogr. Palaeoclimatol. Palaeoecol.*, 85, 149–159.
- Gani, M.R., Bhattacharya, J.P. and MacEachern, J.A. (2009) Using ichnology to determine relative influence of waves, storms, tides, and rivers in deltaic deposits: examples from Cretaceous Western Interior Seaway, USA. In: *Applied Ichnology* (Eds J.A. MacEachern, K.L. Bann, M.K. Gingras and S.G. Pemberton), SEPM Short Course Notes, 52, 209–225.
- García-García, F. (2004) Sedimentary models of coarsegrained deltas in the Neogene basins of the Betic Cordillera (SE Spain): Tortonian and Pliocene examples. *Bol. Geol. Min.*, **115**, 469–494.
- García-García, F., Fernández, J., Viseras, C. and Soria, J.M. (2006) High frequency cyclicity in a vertical alternation of Gilbert-type deltas and carbonate bioconstructions in the late Tortonian, Tabernas Basin, Southern Spain. *Sed. Geol.*, **192**, 123–139.
- García-García, F., Corbí, H., Soria, J.M. and Viseras, C. (2011) Architecture analysis of a river flood-dominated delta during an overall sea-level rise (early Pliocene, SE Spain). Sed. Geol., 237, 102–113.
- García-Ramos, D.A., Corbí, H.A., Pina, J.A.G. and Soria, J.M.M. (2012) Bioestratigrafía de alta resolución basada en foraminíferos planctónicos para el Plioceno inferior del arco de Águilas (cordillera Bética oriental). In: XXVIII

Jornadas de la Sociedad Española de Paleontología y Simposios de los Proyectos n. 587 y 596 del PICG. Valencia y Sóller 1-6 de octubre de 2012. Homenaje a Guillem Colom Casasnovas (1900–1993) (Eds J.-C. Liao, J.A. Gámez Vintaned, J.J. Valenzuela-Ríos and A. García-Forner), pp. 67–39. Libro de Resúmenes. Universitat de València. Valencia; Sociedad Española de Paleontología, Madrid.

- García-Ramos, D.A., Corbí, H. and Soria, J.M.M. (2014) Paleoenvironmental analysis of an Early Pliocene section in the Águilas Basin (Eastern Betic Cordillera). *Geogaceta*, 56, 123–126.
- Garden, C.J., Craw, D., Waters, J.M. and Smith, A. (2011) Rafting rocks reveal marine biological dispersal: A case study using clasts from beach-cast macroalgal holdfasts. *Estuar. Coast. Shelf Sci.*, **95**, 388–394.
- Ghinassi, M. (2007) The effects of differential subsidence and coastal topography on high-order transgressive– regressive cycles: Pliocene nearshore deposits of the Val d'Orcia Basin, Northern Apennines, Italy. *Sed. Geol.*, **202**, 677–701.
- Giannetti, A., Baeza-Carratalá, J.F., Soria-Mingorance, J.M., Dulai, A., Tent-Manclús, J.E. and Peral-Lozano, J. (2018) New paleobiogeographical and paleoenvironmental insight through the Tortonian brachiopod and ichnofauna assemblages from the Mediterranean-Atlantic seaway (Guadix Basin, SE Spain). Facies, 64, 24.
- de Gibert, J.M. and Goldring, R. (2007) An ichnofabric approach to the depositional interpretation of the intensely burrowed Bateig Limestone, Miocene, SE Spain. *Sed. Geol.*, **194**, 1–16.
- de Gibert, J.M., Domènech, R. and Martinell, J. (2007) Bioerosion in shell beds from the Pliocene Roussillon Basin, France: Implications for the (macro) bioerosion ichnofacies model. *Acta Palaeontol. Pol.*, **52**, 783–798.
- Gilbert, G.K. (1885) The topographic feature of lake shores. U.S. Geol. Sur., Annual Report, 5, 104–108.
- Goineau, A., Fontanier, C., Jorissen, F., Buscail, R., Kerhervé, P., Cathalot, C., Pruski, A.M., Lantoine, F., Bourgeois, S., Metzger, E., Legrand, E. and Rabouille, C. (2012) Temporal variability of live (stained) benthic foraminiferal faunas in a river-dominated shelf-faunal response to rapid changes of the river influence (Rhône prodelta, NW Mediterranean). *Biogeosciences*, 9, 1367–1388.
- Grémare, A., Sardá, R., Medernach, L., Jordana, E., Pinedo, S., Amouroux, J.M., Martin, D., Nozais, C. and Charles, F. (1998) On the dramatic increase of *Ditrupa arietina* O.F. Müller (Annelida: Polychaeta) along both the French and the Spanish Catalan coasts. *Estuar. Coast. Shelf Sci.*, 47, 447–457.
- Griveaud, P., Coppier, G., Montenat, C. and Ott d'Estevou,
 P. (1990) Le Néogène des Sierras D'Águilas. In: Les Bassins Néogènes du Domaine Bétique Oriental (Espagne): Tectonique et sédimentation dans un couloir de décrochement. Première partie: Etude Régionale. Doc et Trav. Inst. Geol. Albert-de-Lapparent, Paris no. 12–13, 221–238.
- Hallam, A. (1961) Brachiopod life assemblages from the marlstone rock-bed of Leicestershire. *Palaeontology*, 4, 653–659.
- Hansen, K.S. (1999) Development of a prograding carbonate wedge during sea level fall: Lower Pleistocene of Rhodes, Greece. Sedimentology, 46, 559–576.
- Harding, S.C., Nash, B.P., Petersen, E.U., Ekdale, A.A., Bradbury, C.D. and Dyar, M.D. (2014) Mineralogy and geochemistry of the Main Glauconite Bed in the Middle

Eocene of Texas: Paleoenvironmental implications for the Verdine Facies. *PLoS One*, **9**, 1–26.

- Hartley, J.P. (2014) A review of the occurrence and ecology of dense populations of *Ditrupa arietina* (Polychaeta: Serpulidae). *Mus. Victoria Mem.*, **71**, 85–95.
- He, W., Shi, G.R., Feng, Q., Campi, M.J., Gu, S., Bu, J., Peng, Y. and Meng, Y. (2007) Brachiopod miniaturization and its possible causes during the Permian-Triassic crisis in deep water environments, South China. *Palaeogeogr. Palaeoclimatol. Palaeoecol.*, 252, 145–163.
- Helland-Hansen, W., Steel, R.J. and Sømme, T.O. (2012) Shelf genesis revisited. J. Sediment. Res., 82, 133–148.
- Hendy, A.J., Kamp, P.J. and Vonk, A.J. (2006) Cool-water shell bed taphofacies from Miocene-Pliocene shelf sequences in New Zealand: Utility of taphofacies in sequence stratigraphic analysis. In: Cool-Water Carbonates: Depositional Systems and Palaeoenvironmental Controls (Eds H.M. Pedley and G. Carannante), Geological Society, London, Special Publications, 255, 283-305.
- Hernández-Molina, F.J., Fernández-Salas, L.M., Lobo, F., Somoza, L., Díaz-del-Río, V. and Dias, J.A. (2000) The infralittoral prograding wedge: a new large-scale progradational sedimentary body in shallow marine environments. *Geo-Mar. Lett.*, 20, 109–117.
- Iaccarino, S., Premoli-Silva, I., Biolzi, M., Foresi, L.M., Lirer, F., Turco, E. and Petrizzo, M.R. (2007) Practical Manual of Neogene Planktonic Foraminifera. International School on Planktonic Foraminifera, 6th Course. Università degli Studi di Perugia, Perugia, 140 pp.
- Jorissen, F.J., Fontanier, C. and Thomas, E. (2007) Paleoceanographical proxies based on deep-sea benthic foraminiferal assemblage characteristics. *Dev. Mar. Geol.*, 1, 263–325.
- Kidwell, S.M. (1985) Palaeobiological and sedimentological implications of fossil concentrations. *Nature*, **318**, 457– 460.
- Kidwell, S.M. (1989) Stratigraphic condensation of marine transgressive records: origin of major shell deposits in the Miocene of Maryland. J. Geol., 97, 1–24.
- Kidwell, S.M. (1991) The stratigraphy of shell concentrations. In: *Taphonomy: Releasing the Data Locked in the Fossil Record* (Eds P.A. Allison and D.E.G. Briggs), p. 211–290. Plenum Press, New York, 560 pp.
- Kidwell, S.M. (1998) Time-averaging in the marine fossil record: overview of strategies and uncertainties. *Geobios*, 30, 977–995.
- Kidwell, S.M. and Holland, S.M. (1991) Field description of coarse bioclastic fabrics. *Palaios*, 6, 426–434.
- Kidwell, S.M., Fürsich, F.T. and Aigner, T. (1986) Conceptual framework for the analysis and classification of fossil concentrations. *Palaios*, 1, 228–238.
- Kleipool, L.M., Jong, K., Vaal, E.L. and Reijmer, J.J. (2017) Seismic characterization of switching platform geometries and dominant carbonate producers (Miocene, Las Negras, Spain). Sedimentology, 64, 1676–1707.
- Kondo, Y., Abbott, S.T., Kitamura, A., Kamp, P.J.J., Naish, T.R., Kamataki, T. and Saul, G.S. (1998) The relationship between shellbed type and sequence architecture: examples from Japan and New Zealand. Sed. Geol., 122, 109–127.
- Leckie, R.M. and Olson, H.C. (2003) Foraminifera as proxies for sea-level change on siliciclastic margins. In: *Micropaleontologic Proxies for Sea-Level Change and Stratigraphic Discontinuities* (Eds H.C. Olson and R.M. Leckie), Spec. Publ. SEPM Soc. Sediment. Geol., **75**, 5–19.

© 2018 The Authors. *Sedimentology* published by John Wiley & Sons Ltd on behalf of International Association of Sedimentologists, *Sedimentology*, **66**, 1486–1530

- Leighton, L.R. and Schneider, C.L. (2004) Neighbor proximity analysis, a technique for assessing spatial patterns in the fossil record. *Palaios*, **19**, 396–407.
- Longhitano, S.G. (2008) Sedimentary facies and sequence stratigraphy of coarse-grained Gilbert-type deltas within the Pliocene thrust-top Potenza Basin (Southern Apennines, Italy). Sed. Geol., 210, 87–110.
- MacEachern, J.A., Raychaudhuri, I. and Pemberton, S.G. (1992) Stratigraphic applications of the *Glossifungites* ichnofacies: delineating discontinuities in the rock record. In: *Applications of Ichnology to Petroleum Exploration* (Ed. S.G. Pemberton), pp. 169–198. Society of Economic Paleontologists and Mineralogists, Core Workshop Notes 17, Tulsa.
- MacEachern, J.A., Bann, K.L., Bhattacharya, J.P. and Howell, C.D. Jr (2005) Ichnology of deltas: organism responses to the dynamic interplay of rivers, waves, storms, and tides. In: *River Deltas: Concepts, Models and Examples* (Eds L. Giosan And J.P. Bhattacharya), SEPM Special Publication 83, 49–85.
- MacEachern, J., Bann, K., Gingras, M., Zonneveld, J., Dashtgard, S. and Pemberton, S. (2012a) The ichnofacies paradigm. In: *Trace Fossils as Indicators of Sedimentary Environments* (Eds D. Knaust and R.G. Bromley), pp. 103– 138. Elsevier, Amsterdam.
- MacEachern, J.A., Dashtgard, S.E., Knaust, D., Catuneanu, O., Bann, K.L. and Pemberton, S.G. (2012b) Sequence stratigraphy. In: *Trace Fossils as Indicators of Sedimentary Environments* (Eds D. Knaust, R.G. Bromley), pp. 157–194. Elsevier, Amsterdam.
- Malatesta, A. (1974) Malacofauna pliocenica umbra. Memorie per Servire alla Carta Geologica d'Italia, 13, 1– 498.
- Mancosu, A. and Nebelsick, J.H. (2017) Ecomorphological and taphonomic gradients in clypeasteroid-dominated echinoid assemblages along a mixed siliciclastic-carbonate shelf from the early Miocene of northern Sardinia, Italy. *Acta Palaeontol. Pol.*, **62**, 627–646.
- Martín, J.M., Braga, J.C., Aguirre, J. and Betzler, C. (2004) Contrasting models of temperate carbonate sedimentation in a small Mediterranean embayment: the Pliocene Carboneras Basin, SE Spain. *J. Geol. Soc.*, **161**, 387–399.
- Martinell, J., Kowalewski, M. and Domènech, R. (2012) Drilling predation on serpulid polychaetes (*Ditrupa arietina*) from the Pliocene of the Cope Basin, Murcia region, southeastern Spain. *PLoS One*, **7**, 1–14.
- Massari, F. and Chiocci, F. (2006) Biocalcarenite and mixed cool-water prograding bodies of the Mediterranean Pliocene and Pleistocene: architecture, depositional setting and forcing factors. In: *Cool-Water Carbonates: Depositional Systems and Palaeoenvironmental Controls* (Eds H.M. Pedley and G. Carannante), Geol. Soc. London Spec. Publ., 255, 5–120.
- Massari, F. and D'Alessandro, A. (2012) Facies partitioning and sequence stratigraphy of a mixed siliciclasticcarbonate ramp stack in the Gelasian of Sicily (S Italy): a potential model for Icehouse, distally-steepened Heterozoan ramps. *Rivista Italiana di Paleontologia e Stratigraphia*, **118**, 503–534.
- Massari, F., Sgavetti, M., Rio, D., D'Alessandro, A. and Prosser, G. (1999) Composite sedimentary record of falling stages of Pleistocene glacio-eustatic cycles in a shelf setting (Crotone basin, south Italy). *Sed. Geol.*, **127**, 85–110.
- Massari, F., Rio, D., Sgavetti, M., Prosser, G., D'Alessandro, A., Asioli, A., Capraro, L., Fornaciari, E. and Tateo, F.

(2002) Interplay between tectonics and glacio-eustasy: Pleistocene succession of the Crotone basin, Calabria (southern Italy). *Geol. Soc. Am. Bull.*, **114**, 1183–1209.

- Mayoral, E., Ledesma-Vazquez, J., Baarli, B.G., Santos, A., Ramalho, R., Cachão, M. and Johnson, M.E. (2013) Ichnology in oceanic islands; case studies from the Cape Verde Archipelago. *Palaeogeogr. Palaeoclimatol. Palaeoecol.*, 381, 47–66.
- Middlemiss, F.A. (1962) Brachiopod ecology and lower greensand palaeogeography. *Palaeontology*, 5, 253–267.
- Minchin, D. (2003) Introductions: some biological and ecological characteristics of scallops. Aquat. Living Resour., 16, 521–532.
- Mitchell, N.C. (2012) Modeling the rollovers of sandy clinoforms from the gravity effect on wave-agitated sand. J. Sediment. Res., 82, 464–468.
- Mitchum, R.M. and Van Wagoner, J.C. (1991) Highfrequency sequences and their stacking patterns: sequence-stratigraphic evidence of high-frequency eustatic cycles. Sed. Geol., **70**, 131–160.
- Moissette, P., Cornée, J.J. and Koskeridou, E. (2010) Pleistocene rolling stones or large bryozoan nodules in a mixed siliciclastic-carbonate environment (Rhodes, Greece). *Palaios*, **25**, 24–39.
- Montenat, C., de Reneville, P. and Bizon, G. (1978) Le Néogène des environs d'Aguilas (provinces de Murcia et d'Almeria) Cordilleres bétiques, Espagne. Bulletin Musée National d'Histoire Naturelle, Sciences de la Terre, 68, 37– 54.
- Mount, J.F. (1984) Mixing of siliciclastic and carbonate sediments in shallow shelf environments. *Geology*, **112**, 432–435.
- Mulder, T. and Alexander, J. (2001) The physical character of subaqueous sedimentary density flows and their deposits. *Sedimentology*, **48**, 269–299.
- Myrow, P.M. (2005) Storms and storm deposits. In: *Encyclopedia of Geology* (Eds R.C. Selley, R. Cocks and I. Pilmer), pp. 580–587. Elsevier Limited, Oxford.
- Naish, T.R. and Kamp, P.J.J. (1997) Sequence stratigraphy of sixth-order (41 k.y.) Pliocene-Pleistocene cyclothems, Wanganui basin, New Zealand: a case for the regressive systems tract. *Geol. Soc. Am. Bull.*, **109**, 978–999.
- Nalin, R., Ghinassi, M. and Basso, D. (2010) Onset of temperate carbonate sedimentation during transgression in a low-energy siliciclastic embayment (Pliocene of the Val d'Orcia Basin, Tuscany, Italy). *Facies*, **56**, 353–368.
- Nalin, R., Ghinassi, M., Foresi, L.M. and Dallanave, E. (2016) Carbonate Deposition in Restricted Basins: A Pliocene Case Study From the Central Mediterranean (Northwestern Apennines), Italy. J. Sed. Res., 86, 236–267.
- Neal, J. and Abreu, V. (2009) Sequence stratigraphy hierarchy and the accommodation succession method. *Geology*, 37, 779–782.
- Odin, G.S. and Fullagar, P.D. (1988) Geological significance of the glaucony facies. In: *Green Marine Clays* (Ed. G.S. Odin), Developments in Sedimentology, 45, 295–332.
- ÖNORM L 1084 (2006) Chemical analyses of soils determination of carbonate. In: Austrian Standards Institute (Ed. ÖNORM L 1084), pp. 2–8. Austrian Standards Institute, Vienna.
- Patruno, S., Hampson, G.J. and Jackson, C.A.-L. (2015) Quantitative characterisation of deltaic and subaqueous clinoforms. *Earth Sci. Rev.*, **142**, 79–119.
- Pearson, N.J., Gabriela Mángano, M., Buatois, L.A., Casadío, S. and Raising, M.R. (2013) Environmental variability of

Macaronichnus ichnofabrics in Eocene tidal-embayment deposits of southern Patagonia, Argentina. *Lethaia*, **46**, 341–354.

- Pemberton, S.G., MacEachern, J.A. and Ranger, M.J. (1992) Ichnology and event stratigraphy: the use of trace fossils in recognizing tempestites. In: *Applications of Ichnology* to Petroleum Exploration: A Core Workshop (Ed. S.G. Pemberton), Society for Sedimentary Geology Core Workshop, 17, 85–118.
- Pemberton, S.G., MacEachern, J.A., Gingras, M.K. and Saunders, T.D. (2008) Biogenic chaos: Cryptobioturbation and the work of sedimentologically friendly organisms. *Palaeogeogr. Palaeoclimatol. Palaeoecol.*, 270, 273–279.
- Pepe, F., Bertotti, G., Ferranti, L., Sacchi, M., Collura, A.M., Passaro, S. and Sulli, A. (2014) Pattern and rate of post-20 ka vertical tectonic motion around the Capo Vaticano Promontory (W Calabria, Italy) based on offshore geomorphological indicators. *Quatern. Int.*, 332, 85–98.
- Pérez-Asensio, J.N., Aguirre, J. and Rodríguez-Tovar, F.J. (2017) The effect of bioturbation by polychaetes (Opheliidae) on benthic foraminiferal assemblages and test preservation. *Palaeontology*, **60**, 807–827.
- **Pervesler, P., Uchman, A.** and **Hohenegger, J.** (2008) New methods for ichnofabric analysis and correlation with orbital cycles exemplified by the Baden-Sooss section (Middle Miocene, Vienna Basin). *Geol. Carpath.*, **59**, 395–409.
- Pirmez, C., Pratson, L.F. and Steckler, M.S. (1998) Clinoform development by advection-diffusion of suspended sediment: Modeling and comparison to natural systems. J. Geophys. Res., 103, 24141–24157.
- Plint, A.G. (1988) Sharp-based shoreface sequences and 'offshore bars' in the Cardium Formation of Alberta: their relationship to relative changes in sea level. In: Sea-level Changes: An Integrated Approach (Eds C.K. Wilgus, B.S. Hastings, C.G.St.C. Kendall, H.W. Posamentier, C.A. Rossand and J.C. Van Wagoner), Society of Economic Paleontologists and Mineralogists Special Publications, 42, 357–370.
- Plint, A.G. and Nummedal, D. (2000) The falling stage systems tract: recognition and importance in sequence stratigraphic analysis. *Geol. Soc., London, Spec. Pub.*, 172, 1–17.
- Pomar, L. (2001) Types of carbonate platforms: a genetic approach. Basin Res., 13, 313–334.
- Pomar, L. and Kendall, C.G.C. (2008) Architecture of carbonate platforms: a response to hydrodynamics and evolving ecology. In: *Controls on Carbonate Platform and Reef Development* (Eds J. Lukasik and J. A Simo), SEPM Special Publication, 89, 187–216.
- Pomar, L. and Ward, W.C. (1994) Response of a late Miocene Mediterranean reef platform to high-frequency eustasy. *Geology*, 22, 131–134.
- Pomar, L., Obrador, A. and Westphal, H. (2002) Subwavebase cross-bedded grainstones on a distally steepened carbonate ramp, Upper Miocene, Menorca, Spain. Sedimentology, 49, 139–169.
- Pomar, L., Aurell, M., Bádenas, B., Morsilli, M. and Al-Awwad, S.F. (2015) Depositional model for a prograding oolitic wedge, Upper Jurassic, Iberian basin. *Mar. Pet. Geol.*, 67, 556–582.
- Postma, G. (1990) An analysis of the variation in delta architecture. *Terra Nova*, **2**, 124–130.
- Postma, G., Nemec, W. and Kleinspehn, K.L. (1988) Large floating clasts in turbidites: a mechanism for their emplacement. *Sed. Geol.*, **58**, 47–61.

- Pouchou, J.L. and Pichoir, F. (1991) Quantitative analysis of homogeneous or stratified microvolumes applying the model "PAP". In: *Electron Probe Quantitation* (Eds K.F.J. Heinrich and D.E. Newbury), pp. 31–75. Plenum Press, New York, NY.
- Rasmussen, T.L. (2005) Systematic paleontology and ecology of benthic foraminifera from the Plio-Pleistocene Kallithea Bay section, Rhodes, Greece. *Cushman Foun. Spec. Pub.*, 39, 53–157.
- Read, J.F. (1985) Carbonate platform facies models. Am. Assoc. Petrol. Geol. Bulletin, 69, 1–21.
- Reolid, M., García-García, F., Tomašových, A. and Soria, J.M. (2012) Thick brachiopod shell concentrations from prodelta and siliciclastic ramp in a Tortonian Atlantic-Mediterranean strait (Miocene, Guadix Basin, southern Spain). Facies, 58, 549–571.
- Reuter, M., Piller, W.E., Brandano, M. and Harzhauser, M. (2013) Correlating Mediterranean shallow water deposits with global Oligocene-Miocene stratigraphy and oceanic events. *Global Planet. Change*, **111**, 226–236.
- Rich, J.L. (1951) Three critical environments of deposition, and criteria for recognition of rocks deposited in each of them. *Geol. Soc. Am. Bull.*, 62, 1–20.
- Robba, E. (1996) Autoecology of some Pliocene thin-shelled pectinids. In: Autecology of Selected Fossil Organisms: Achievements and Problems (Ed. A. Cherchi), Bollettino della Società Paleontologica Italiana, Special Volume 3, 159–174.
- Rodríguez-Tovar, F.J. and Aguirre, J. (2014) Is Macaronichnus an exclusively small, horizontal and unbranched structure? Macaronichnus segregatis degiberti isubsp. nov. Spanish J. Palaeontol., 29, 131–142.
- Roetzel, R. and Pervesler, P. (2004) Storm-induced event deposits in the type area of the Grund Formation (Middle Miocene, Lower Badenian) in the Molasse Zone of Lower Austria. *Geol. Carpath.*, **55**, 87–102.
- Rothwell, R.G. and Croudace, I.W. (2015) Twenty years of XRF core scanning marine sediments: What do geochemical proxies tell us? In: *Micro-XRF Studies of Sediment Cores: Applications of a Non-Destructive Tool for the Environmental Sciences* (Eds I.W. Croudace and R.G. Rothwell), pp. 25–102. Springer, Dordrecht.
- Ruban, D.A. (2015) Worldwide application of synthem stratigraphy in the 21st century: a bibliographical survey. *Proc. Geol. Assoc.*, **126**, 307–313.
- Ruffell, A. and Wach, G. (1998) Firmgrounds-key surfaces in the recognition of parasequences in the Aptian Lower Greensand Group, Isle of Wight (southern England). Sedimentology, 45, 91–107.
- Sanfilippo, R. (1999) Ditrupa brevis n. sp., a new serpulid from the Mediterranean Neogene with comments on the ecology of the genus. Riv. Ital. Paleontol. Stratigr., 105, 455–463.
- Scarponi, D., Huntley, J.W., Capraro, L. and Raffi, S. (2014) Stratigraphic paleoecology of the Valle di Manche section (Crotone Basin, Italy): a candidate GSSP of the Middle Pleistocene. *Palaeogeogr. Palaeoclimatol. Palaeoecol.*, 402, 30–43.
- Schlager, W. (2004) Fractal nature of stratigraphic sequences. Geology, 32, 185–188.
- Schlager, W. (2010) Ordered hierarchy versus scale invariance in sequence stratigraphy. Int. J. Earth Sci., 99, 139–151.
- Sgarrella, F. and Moncharmont Zei, M. (1993) Benthic Foraminifera of the Gulf of Naples (Italy): systematics and

© 2018 The Authors. *Sedimentology* published by John Wiley & Sons Ltd on behalf of International Association of Sedimentologists, *Sedimentology*, **66**, 1486–1530

autoecology. Bollettino della Società Paleontologica Italiana, **32**, 145–264.

- Silva, P.G., Goy, J.L., Somoza, L., Zazo, C. and Bardají, T. (1993) Landscape response to strike-slip faulting linked to collisional settings: Quaternary tectonics and basin formation in the Eastern Betics, Southeast Spain. *Tectonophysics*, 224, 289–303.
- Soria, J.M., Fernández, J., García, F. and Viseras, C. (2003) Correlative lowstand deltaic and shelf systems in the Guadix Basin (Late Miocene, Betic Cordillera, Spain): the stratigraphic record of forced and normal regressions. J. Sediment. Res., 73, 912–925.
- Sullivan, N.B. and Brett, C.E. (2013) Integrating magnetic susceptibility data with sequence stratigraphy in the ironstone bearing successions (Lower Silurian) of eastern North America. *Stratigraphy*, **10**, 261–280.
- Swift, D.J.P. and Thorne, J.A. (1991) Sedimentation on continental margins, I: a general model for shelf sedimentation. In: *Shelf Sand and Sandstone Bodies* (Eds D.J.P. Swift, G.F. Oertel, R.W. Tillman and J.A. Thorne), IAS Special Publication, 14, 3-31.
- Talling, P.J., Masson, D.G., Sumner, E.J. and Malgesini, G. (2012) Subaqueous sediment density flows: depositional processes and deposit types. *Sedimentology*, 59, 1937–2003.
- Taylor, A., Goldring, R. and Gowland, S. (2003) Analysis and application of ichnofabrics. *Earth Sci. Rev.*, **60**, 227–259.
- Thorne, J. (1995) On the scale independent shape of prograding stratigraphic units. In: *Fractals in Petroleum Geology and Earth Processes* (Eds C.C. Barton and P.R. La Pointe), pp. 97-112. Springer, Boston, MA.
- Tomašových, A. and Kidwell, S.M. (2017) Nineteenthcentury collapse of a benthic marine ecosystem on the open continental shelf. *Proc. R. Soc. B*, **284**, 20170328.
- Tomašových, A., Fürsich, F.T. and Olszewski, T.D. (2006) Modeling shelliness and alteration in shell beds: variation in hardpart input and burial rates leads to opposing predictions. *Paleobiology*, **32**, 278–298.
- Tomassetti, L. and Brandano, M. (2013) Sea level changes recorded in mixed siliciclastic–carbonate shallow-water deposits: The Cala di Labra Formation (Burdigalian, Corsica). *Sed. Geol.*, **294**, 58–67.
- Uchman, A., Demírcan, H., Toker, V., Derman, A.S., Sevim, S. and Szulc, J. (2002) Relative sea-level changes recorded in borings from a Miocene rocky shore of the Mut Basin, southern Turkey. Ann. Soc. Geol. Pol., 72, 263–270.
- Uchman, A., Johnson, M.E., Rebelo, A.C., Melo, C., Cordeiro, R., Ramalho, R.S. and Ávila, S.P. (2016) Vertically-oriented trace fossil *Macaronichnus segregatis* from Neogene of Santa Maria Island (Azores; NE Atlantic) records vertical fluctuations of the coastal groundwater mixing zone on a small oceanic island. *Geobios*, 49, 229–241.
- Vail, P.R., Audemard, F., Bowman, S.A., Eisner, P.N. and Pérez-Cruz, G. (1991) The stratigraphic signatures of tectonics, eustasy and sedimentology – an overview. In: *Cycles and Events in Stratigraphy* (Eds G. Einsele, W. Ricken and A. Seilacher), pp. 617–659. Springer-Verlag, Berlin.
- Violanti, D. (2012) Pliocene Mediterranean foraminiferal biostratigraphy: a synthesis and application to the paleoenvironmental evolution of Northwestern Italy. In: *Stratigraphic Analysis of Layered Deposits* (Ed. Ö. Elitok), pp. 123–160. InTech Open Access Publisher: Rijeka.

Available at: https://www.intechopen.com/books/stratigra phic-analysis-of-layered-deposits/pliocene-mediterraneanforaminiferal-biostratigraphy-a-synthesis-and-applicationto-the-paleoenviro

- Waller, T.H. (2011) Neogene Paleontology of the Northern Dominican Republic. 24. Propeamussiidae and Pectinidae (Mollusca: Bivalvia: Pectinoidea) of the Cibao Valley. Bull. Am. Paleontol., 381, 1–198.
- Walsh, J.P., Nittrouer, C.A., Palinkas, C.M., Ogston, A.S., Sternberg, R.W. and Brunskill, G.J. (2004) Clinoform mechanics in the Gulf of Papua, New Guinea. *Cont. Shelf Res.*, 24, 2487–2510.
- Wanless, H.R., Tedesco, L.P. and Tyrrell, K.M. (1988) Production of subtidal and surficial tempestites by hurricane Kate, Caoicos platform, British West Indies. J. Sediment. Petrol., 58, 739–750.
- Yesares-García, J. and Aguirre, J. (2004) Quantitative taphonomic analysis and taphofacies in lower Pliocene temperate carbonate-siliciclastic mixed platform deposits (Almería-Níjar basin, SE Spain). *Palaeogeogr. Palaeoclimatol. Palaeoecol.*, 207, 83–103.
- Zecchin, M. (2007) The architectural variability of smallscale cycles in shelf and ramp clastic systems: the controlling factors. *Earth Sci. Rev.*, **84**, 21–55.
- Zecchin, M. and Catuneanu, O. (2013) High-resolution sequence stratigraphy of clastic shelves I: units and bounding surfaces. *Mar. Pet. Geol.*, **39**, 1–25.
- Zecchin, M. and Catuneanu, O. (2017) High-resolution sequence stratigraphy of clastic shelves VI: Mixed siliciclastic-carbonate systems. *Mar. Pet. Geol.*, 88, 712– 723.
- Zecchin, M., Caffau, M., Catuneanu, O. and Lenaz, D. (2017) Discrimination between wave-ravinement surfaces and bedset boundaries in Pliocene shallow-marine deposits, Crotone Basin, southern Italy: an integrated sedimentological, micropaleontological and mineralogical approach. Sedimentology, 64, 1755–1791.
- Zuschin, M. and Stanton, R.J. Jr (2002) Paleocommunity reconstruction from shell beds: a case study from the Main Glauconite Bed, Eocene, Texas. *Palaios*, **17**, 602–614.

Manuscript received 3 November 2017; revision accepted 20 September 2018

Supporting Information

Additional information may be found in the online version of this article:

Fig. S1. Photomosaic of the base of the Terreros section, showing the cyclically bedded synthem SP0 (Zanclean, MPl1–MPl2 biozones) and the overlying calcirudites of SP1 (MPl3 biozone *fide* Montenat *et al.*, 1978) on top, resting on an erosion surface (SP0–SP1 unconformity).

Fig. S2. Some examples of allochthonous elements in FA4 and FA3.